INVEST IN PROPERTY 99 (PTY) LTD MINING OPERATION LEJWELEPUTSWA MUNICIPAL DISTRICT FREE STATE PROVINCE

FINAL SCOPING REPORT



REFERENCE NUMBER: FS 30/5/1/2/2/10077 MR

August 2023

PREPARED FOR:

Invest in Property 99 (Pty) Ltd 14 River Street Christiana 2680

Contact Person: Mr SJ Mace

Cell: 076 335 5332

E-mail: shawn.intrax@gmail.com

PREPARED BY:

Greenmined Environmental
Unit MO1, No 107, AECI site
Baker Square, Paardevlei
De Beers Avenue, Somerset West
7130

Contact Person: Mrs S Smit

Tel: 021 851 2673

Email: Sonette.s@greenmined.co.za





EXECUTIVE SUMMARY

Invest in Property 99 (Pty) Ltd applied for environmental authorisation to mine alluvial diamonds and gold from a 20 207.3968 ha area that extends over thirty-six properties in the Lejweleputswa magisterial district of the Free State Province. Even though the project application extends over a vast area, the Applicant proposes to divide the mining right footprint (hereinafter referred to as the "major area") into smaller mining areas of ±2 ha each (hereinafter referred to as the "minor areas") that will be positioned in between areas of agricultural importance. In other words, the total footprint to be disturbed by mining activities at any given time calculates to ±12 ha of the 20 207.3968 ha mining right area, upon which a mined-out minor area has to be rehabilitated prior to the opening of a subsequent minor area. This rehabilitation will also be done with consent from the landowner, prior to the reopening of the next area. The current project proposal will entail the disturbance of ±0.06% of the mining right area (major area) at any given time, as concurrent rehabilitation (strip-mining) is proposed.

Upon commencement, the proposed project will trigger listed activities (see Table below) in terms of the National Environmental Management Act, 1998 (Act 107 of 1998) and the Environmental Impact Assessment Regulations 2014 (as amended) and therefore requires an environmental impact assessment (EIA) that assess project specific environmental impacts and alternatives, consider public input, and propose mitigation measures, to ultimately culminate in an environmental management programme that informs the competent authority (Department of Mineral Resources and Energy) when considering the environmental authorisation.

Should the MR be issued and the mining of alluvial diamonds and gold be allowed, the proposed project will comprise of activities that can be divided into three key phases (discussed in more detail in the report) namely the:

- (1) Site establishment/construction phase which will involve the demarcation of each minor area's boundaries and required buffer no-go zones pertaining to existing infrastructure and areas of significant importance identified during the environmental impact assessment. Site establishment will further necessitate the clearing of vegetation, stripping and stockpiling of topsoil, and establishing site infrastructure.
- (2) Operational phase that is presently expected to entail the simultaneous mining of six (6) minor mining areas within the footprint of the major mining right area. Upon the prospecting and exploration of allowable (agreed to by the landowner) farm portions, the opencast and strip-mining method will be used to recover diamond bearing gravel that will be processed, upon which the concentrated product is transported to an off-site recovery plant.
- (3) Decommissioning phase which will include activities that can be divided into medium- and long term categories. In the medium term, rehabilitation will entail the continuous reinstatement of mined-out minor areas through the use of overburden and spoil material to backfill excavation pits, reinstatement of



decommissioned processing areas, rehabilitation of settling ponds as well restoring eroded areas and the management of weeds and invasive plant species. In the long term, rehabilitation will comprise the reinstatement of all remaining disturbed areas (mining related) prior to the submission of a closure application to the Department of Mineral Resources and Energy (DMRE).

Alternatives:

Site Alternative 1 was identified during the planning phase by the Applicant and project team, as the preferred and only viable site alternative. Should viable site alternatives be identified during the EIA process, the project team will heed the suggestions, and investigate the possible implementation thereof. Such site alternatives (if identified) will be discussed in detail in the draft EIAR to be distributed for public comments.

Project Alterative 1 entails the winning of alluvial diamonds and gold from minor areas (±2 ha) to be operated within the footprint of the major footprint area (20 207.3968a). The current project alternative proposes the simultaneous operation of six (6) minor areas through opencast and strip-mining methods, with the concentrate, recovered at the processing plant, transported to an off-site recovery plant. The operation of all minor areas will be in accordance with the conditions of the surface use agreement to be signed by the Applicant and landowner prior to the commencement of mining. PA1 entails the disturbance of ±0.06% of the proposed footprint area at any given time as concurrent rehabilitation is proposed. Additional project alternatives can be considered during the EIA process as supplementary information is obtained, and the stakeholders and I&AP's contribute their knowledge towards the proposed project.

Technology/Design Alternatives: As with the project alternatives, technology and design alternatives will be considered during the EIA process and discussed in the DEIAR. The following technology/design principles will be considered by the Applicant and project team:

- The use of permanent infrastructure as opposed to temporary infrastructure;
- The processing of the concentrate at a remote recovery plant opposed to the use of a locally established plant.

No-go Alternative: The no-go alternative entails no change to the status quo and is therefore a real alternative that needs to be considered. In the event that the no-go alternative is implemented the land use of the area will remain that of agriculture, crop production, and game/livestock farming with the diamond and gold resources unmined. Amongst others, the socio-economic impact of mining on current, and future land uses of the study area will be compared to the status quo and will be considered as part of the EIA process, and discussed in the DEIAR.

Public Participation Process:

The relevant stakeholders and I&AP's were informed of the mining right application by means of advertisements in the Noordkaap Bulletin, and on-site notices that will be placed at conspicuous places.



Upon submission of the mining right application, and in accordance with the timeframes stipulated in the EIA Regulations, 2014 (as amended) the Draft Scoping Report (DSR) was compiled to allow perusal of the report by the I&AP's and stakeholders listed above. A notification letter inviting comments as well as invitation to a public meeting on the DSR over a 30-days commenting period (ending 15 August 2023), was sent to the landowners, neighbouring landowners, stakeholders, and any other I&AP's that may register on the project. A 30-day commenting period, ending 15 Augustus 2023, was allowed for perusal of the documentation and submission of comments. No response for attending the public meeting was received. Comments or response received on the DSR were incorporated into the Final Scoping Report to be submitted to DMRE for decision making.

Scoping Report:

The scoping report identifies the potential positive and negative impacts that the proposed mining project may have on the environment and the community as well as the aspects that may impact on the socio-economic conditions of directly affected persons, and proposes possible mitigation measure that could be applied to modify / remedy / control / stop the identified impacts. The impacts and mitigation measures noted in the scoping report must be assessed and elaborated on as part of the EIA process, and the findings discussed in the Environmental Impact Assessment Report.

Plan of Study for the Environmental Impact Assessment Process:

The aspects to be assessed as part of the environmental impact assessment process will include, but not be limited to, the following:

- 1. Various alternatives that will in turn dictate the design and layout of the proposed project.
- 2. Upon deciding on the preferred alternatives, the applicability of the listed activities in terms of the NEMA EIA Regulations, 2014 (as amended) will be confirmed and aligned with the most recent proposal.
- 3. The need and desirability of the proposed activity will be discussed in detail and weighed against the nogo option of upholding the *status quo* at the study area.
- 4. The inputs received during the public participation process (first- and second phase) will be assessed and considered by the project team during the EIA process.
- 5. The findings, recommendations and management measure proposed in any specialist studies will be assessed during the EIA process and incorporated into the DEIAR.
- 6. The impact of the proposed project on the physical-, biological-, and human environments will be assessed.
- 7. Mitigation measures will be proposed to control, modify, remedy or stop the impacts associated with the proposed activity on the surrounding environment.
- 8. Any additional requirements submitted by the DMRE will be incorporated into the DEIAR and treated accordingly.



1. TABLE OF CONTENTS

	EXE	CUTIVE SUMMARY	2
1.	T	ABLE OF CONTENTS	5
2.	C	ONTACT PERSON AND CORRESPONDENCE ADDRESS	13
	a)	Details of: Greenmined Environmental	13
	i)	The EAP who prepared the report	13
	ii)	Expertise of the EAP	13
	b)	Description of the property	14
	c)	Locality map	16
	d)	Description of the scope of the proposed overall activity	16
	i)	Listed and specified activities	16
	ii)	Description of the activities to be undertaken	18
	e)	Policy and Legislative Context	25
	f)	Need and desirability of the proposed activities	27
	g)	Period for which the environmental authorization is required	29
	h)	Description of the process followed to reach the proposed preferred site.	30
	i)	Details of all alternatives considered	30
	ii)	Details of the Public Participation Process Followed	33
	iii)	Summary of issues raised by I&Aps	37
	iv)) The Environmental attributes associated with the sites	62
	i)	Impacts Identified	83
	j)	Methodology used in determining the significance of environmental impacts	92
	k) alteri	The positive and negative impacts that the proposed activity (in terms of the initial site layout) and natives will have on the environment and the community that may be affected.	98
	l)	The possible mitigation measures that could be applied and the level of risk	100
	m)	The outcome of the site selection Matrix Final Site Layout Plan	107
	n)	Motivation where no alternative sites were considered	107
	0)	Statement motivating the preferred site	107
3.	Pl	LAN OF STUDY FOR THE ENVIRONMENTAL IMPACT ASSESSMENT PROCESS	108
	a)	Description of alternatives to be considered including the option of not going ahead with the activity	108
	b)	Description of the aspects to be assessed as part of the environmental impact assessment process	
	c)	Description of aspects to be assessed by specialists	110
	d) alteri	Proposed method of assessing the environmental aspects including the proposed method of assessing natives	
	e)	The proposed method of assessing duration significance	111
	f)	The stages at which the competent authority will be consulted	112
	g) cond	Particulars of the public participation process with regard to the Impact Assessment process that will be lucted	
	i)	Steps to be taken to notify interested and affected parties.	113
	ii)	Details of the engagement process to be followed	113
	iii)	Description of the information to be provided to Interested and Affected Parties	113
	h)	Description of the tasks that will be undertaken during the environmental impact assessment process	



j) Other Information required by the competent Authority	risks that need to be managed and monitored	
LIST OF FIGURES LIST OF LIS	-	
UNDERTAKING REGARDING CORRECTNESS OF INFORMATION		
LIST OF FIGURES Figure 1: Satellite view indicating the position of Site Alternative 1 within the surrounding landscape (image obtained from Google Earth)		
LIST OF FIGURES Figure 1: Satellite view indicating the position of Site Alternative 1 within the surrounding landscape (image obtained from Google Earth)	•	
Figure 1: Satellite view indicating the position of Site Alternative 1 within the surrounding landscape (image obtained from Google Earth)	m) UNDERTAKING REGARDING LEVEL OF AGREEMENT	122
from Google Earth)	<u>LIST OF FIGURES</u>	
Figure 3: Indication of the simplified geology of the study area as obtained from the Council of Geoscience		, -
Figure 4: Map showing the alluvial diamond (blue triangle) and diamond in kimberlite (red triangle) resources within the study area	Figure 2: Charts showing the climatic averages of the Piketberg area (image obtained from SAExplore	r)62
study area	the state of the s	
obtained from BGIS Map Viewer – National Wetlands and NFEPA)		
Figure 6: Map showing the location of the Vaal Downstream/Bloemhof Sub Water Management Area (WMA No. 10) (yellow polygon) (Image obtained from BGIS Map Viewer – National Wetlands and NFEPA)		
Highvled Alluvial Vegetation (AZa5); light brown shows Kimberley Thornveld (SVk4), and dark brown shows the extent of Schmidtsdrift Thornveld (SVk6) (Image obtained from BGIS Map Viewer – National Wetlands and NFEPA)	Figure 6: Map showing the location of the Vaal Downstream/Bloemhof Sub Water Management Area	a (WMA No. 10)
of Schmidtsdrift Thornveld (SVk6) (Image obtained from BGIS Map Viewer – National Wetlands and NFEPA)	Figure 7: Vegetation types over which the proposed mining area extends. Where the light purple p	olygon indicates
Figure 8: Free State Biodiversity Plan showing the proposed mining area that extends over an ESA1 area	Highvled Alluvial Vegetation (AZa5); light brown shows Kimberley Thornveld (SVk4), and dark brown s	shows the extent
Figure 9: The Mining and Biodiversity importance map with the proposed mining footprint indicated by the red polygon. Black – Legally protected, mining prohibited; Dark Brown – Highest biodiversity importance, highest risk for mining; Lighter Brown – High biodiversity importance, high risk to mining; Dull Yellow – Moderate biodiversity importance, moderate risk for mining	, , , , ,	•
Black – Legally protected, mining prohibited; Dark Brown – Highest biodiversity importance, highest risk for mining; Lighter Brown – High biodiversity importance, high risk to mining; Dull Yellow – Moderate biodiversity importance. moderate risk for mining		
Lighter Brown – High biodiversity importance, high risk to mining; Dull Yellow – Moderate biodiversity importance. moderate risk for mining		
moderate risk for mining		_
Figure 10: The SAHRA palaeontological sensitivity map shows that the proposed mining footprint (red polygon) extends over areas of High, Moderate, Low, Insignificant/Zero, or Unknown concern		
over areas of High, Moderate, Low, Insignificant/Zero, or Unknown concern	· · · · · · · · · · · · · · · · · · ·	
Figure 11: Indication of the population groups of the Tokologo municipal area		
Figure 12: Gender profile of the Tokologo municipal area		
Figure 13: School attendance based on gender distribution		
Figure 14: Education levels of the Tokologo population	· · · · · · · · · · · · · · · · · · ·	
Figure 15: Number of people compared to various education levels		
Figure 16: Average household income		
Figure 17: Labour absorption figures	· · · · · · · · · · · · · · · · · · ·	
Figure 18: Youth unemployment rate of Tokologo local municipality		
Figure 19: Land use of the study area where the mining footprint is shown by the red polygon		
Figure 20: Elevation profile of the proposed mining area from the highest point in the south (1 278 mamsl) to the lower reaches of the Vaal River (1 195 mamsl)		
reaches of the Vaal River (1 195 mamsl)		
obtained from BGIS Map Viewer – National Wetlands and NFEPA)		
LIST OF TABLES Table 1: Listed and specified activities triggered by the associated mining activities	Figure 21: Map showing the location of wetland pockets (blue) within the proposed mining area (red	polygon) (Image
Table 1: Listed and specified activities triggered by the associated mining activities		
Table 2: Applicable legislation and guidelines used to compile the report		
Table 3: GPS coordinates of the proposed mining footprint area		
Table 4: List of stakeholders and I&AP's that were informed of the project and availability of the DSR33		



Table 6: Sex ratio (male per 100 female – 102)	73
Table 7: Table to be used to obtain an overall rating of severity, taking into consideration the various criteria	94
Table 8: Criteria for the rating of duration.	94
Table 9: Criteria for the rating of extent / spatial scale	95
Table 10: Example of calculating overall consequence	95
Table 11: Criteria for the rating of frequency.	95
Table 12: Criteria for the rating of probability	
Table 13: Example of calculating overall likelihood.	
Table 14: Determination of overall environmental significance.	96
Table 15: Description of environmental significance and related action required	97
Table 16: Table listing the identified impacts, residual risks to be managed and monitored	115

LIST OF APPENDICES

Curriculum Vitae of the Environmental Assessment Practitioner Appendix 1 Appendix 2 Proof of Experience of the Environmental Assessment Practitioner Appendix 3 Regulation 2.2 Mine Map Appendix 4 Site Layout Plan Appendix 5 Boshoff 99 Heritage Desktop Assessment Final IIP 99 draft SLP -New application Appendix 6 Appendix 7 Comments and response report Appendix 8 Proof of public participation

LIST OF ACRONYMS

ABET Adult Basic Education and Training

ASAPA Association for Southern African Professional Archaeologist

ASTM American Society for Testing and Materials

BID Background Information Document

CBA Critical Biodiversity Areas

CRR Comments and Response Report

DEIAR Draft Environmental Impact Assessment Report

DMRE Department of Mineral Resources and Energy

DSR Draft Scoping Report

DWS Department of Water and Sanitation

EA Environmental Authorisation

EAP Environmental Assessment Practitioner

ECO Environmental Control Officer

EIA Environmental Impact Assessment

EMPR Environmental Management Programme

ESA Ecological Support Areas

FEIAR Final Environmental Impact Assessment Report

FEPA Freshwater Ecosystem Priority Area



FSR Final Scoping Report

GDP Gross Domestic Product

HIA Heritage Impact Assessment
I&AP Interested and Affected Party
LED Local Economic Development

MHSA Mine Health and Safety Act, 1996 (Act No 29 of 1996)

MPRDA Minerals and Petroleum Resources Development Act, 2002 (Act No 28 of 2002)

MR Mining Right

NEM:AQA National Environmental Management: Air Quality Control Act, 2004 (Act No 39 of 2004)

NEM:BA National Environmental Management: Biodiversity Act, 2004 (Act No 10 of 2004)

NEM:WA National Environmental Management: Waste Act, 2008 (Act No 59 of 2008)

NEMA National Environmental Management Act, 1998 (Act No 107 of 1998)

NHRA National Heritage Resources Act, 1999 (Act No 25 of 1999)

NRTA National Road Traffic Act, 1996 (Act No 25 of 1999)

NWA National Water Act, 1998 (Act No 36 of 1998)

OHSA Occupational Health and Safety Act, 1993 (Act No 85 of 1993)

PA1 Project Alternative 1

PCB's Polychlorinated Biphenyls

PCO Pest Control Officer

PPE Personal Protection Equipment

PR Prospecting Right

ROM Run of Mine

SA1 Site Alternative 1

SAMBF South African Mining and Biodiversity Forum

SAMRAD South African Mining Mineral Resources Administration System

SANBI South African National Biodiversity Institute

SANS South African National Standards

SLP Social and Labour Plan
WMA Water Management Area

WULA Water Use Licence Application

ZAR Zuid-Afrikaanse Republic

DEFINITIONS

Agricultural active land Land that is actively used as farmland (cropland) or pasture (rangeland) by the landowner or lawfully authorised entity.

Major area The mining right area comprising of 20 207.3968 ha.



Minor area

An area of ±2 ha that falls within the boundary of the mining right footprint (20 207.3968 ha). To be operated as a single unit that will be rehabilitated prior to commencement of a subsequent ±2 ha area. The current project proposal is for a maximum of six (6) minor areas to be operated simultaneously. This rehabilitation will also be done with consent from the landowner, prior to the reopening of the next area.



SCOPING REPORT

FOR LISTED ACTIVITIES ASSOCIATED WITH MINING RIGHT AND/OR BULK SAMPLING ACTIVITIES INCLUDING TRENCHING IN CASES OF ALLUVIAL DIAMOND PROSPECTING

SUBMITTED FOR ENVIRONMENTAL AUTHORIZATIONS IN TERMS OF THE NATIONAL ENVIRONMENTAL MANAGEMENT ACT, 1998 AND THE NATIONAL ENVIRONMENTAL MANAGEMENT WASTE ACT, 2008, IN RESPECT OF LISTED ACTIVITIES THAT HAVE BEEN TRIGGERED BY APPLICATIONS IN TERMS OF THE MINERAL AND PETROLEUM RESOURCES DEVELOPMENT ACT, 2002 (MPRDA) (AS AMENDED).

NAME OF APPLICANT: Invest in Property 99 (Pty) Ltd

TEL NO: 076 335 5332

FAX NO: -

POSTAL ADDRESS: 14 River Street, Christiana, 2680
PHYSICAL ADDRESS: 14 River Street, Christiana, 2680

FILE REFERENCE NUMBER SAMRAD: FS 30/5/1/2/2/10177 MR





IMPORTANT NOTICE

In terms of the Mineral and Petroleum Resources Development Act (Act 28 of 2002 as amended), the Minister must grant a prospecting or mining right if among others the mining "will not result in unacceptable pollution, ecological degradation or damage to the environment".

Unless an Environmental Authorisation can be granted following the evaluation of an Environmental Impact Assessment and an Environmental Management Programme report in terms of the National Environmental Management Act (Act 107 of 1998) (NEMA), it cannot be concluded that the said activities will not result in unacceptable pollution ecological degradation or damage to the environment.

In terms of section 16(3)(b) of the EIA Regulations, 2014, any report submitted as part of an application must be prepared in a format that may be determined by the Competent Authority and in terms of section 17 (1) (c) the competent Authority must check whether the application has taken into account any minimum requirements applicable or instructions or guidance provided by the competent authority to the submission of applications.

It is therefore an instruction that the prescribed reports required in respect of applications for an environmental authorisation for listed activities triggered by an application for a right or permit are submitted in the exact format of, and provide all the information required in terms of this template. Furthermore please be advised that failure to submit the information required in the format provided in this template will be regarded as a failure to meet requirements of the Regulation and will lead to the Environmental Authorisation being refused.

It is furthermore an instruction that the Environmental Assessment Practitioner must process and interpret his/her research and analysis and use the findings thereof to compile the information required herein. (Unprocessed supporting information may be attached as appendices). The EAP must ensure that the information required is placed correctly in the relevant sections of the Report, in order, and under the provided headings as set out below, and ensure that the report is not cluttered with un-interpreted information and that it unambiguously represents the interpretation of the Applicant.



OBJECTIVE OF THE SCOPING PROCESS

- 1) The objective of the scoping process is to, through a consultative process-
- (a) identify the relevant policies and legislation relevant to the activity;
- (b) motivate the need and desirability of the proposed activity, including the need and desirability of the activity in the context of the preferred location;
- (c) identify and confirm the preferred activity and technology alternative through an impact and risk assessment and ranking process;
- (d) identify and confirm the preferred site, through a detailed site selection process, which includes an impact and risk assessment process inclusive of cumulative impacts and a ranking process of all the identified alternatives focusing on the geographical, physical, biological, social, economic, and cultural aspects of the environment;
- (e) identify the key issues to be addressed in the assessment phase;
- (f) agree on the level of assessment to be undertaken, including the methodology to be applied, the expertise required as well as the extent of further consultation to be undertaken to determine the impacts and risks the activity will impose on the preferred site through the life of the activity, including the nature, significance, consequence, extent, duration and probability of the impacts to inform the location of the development footprint within the preferred site, and
- (g) identify suitable measures to avoid, manage, or mitigate identified impacts and to determine the extent of the residual risks that need to be managed and monitored.



SCOPING REPORT

2. CONTACT PERSON AND CORRESPONDENCE ADDRESS

a) Details of: Greenmined Environmental

In terms of the National Environmental Management Act, 1998 (Act No 107 of 1998) (NEMA) the proponent must appoint an independent Environmental Assessment Practitioner (EAP) to undertake the environmental impact assessment (EIA) of any activities regulated in terms of the aforementioned Act. Invest in Property 99 (Pty) Ltd (hereinafter the "Applicant") appointed Greenmined Environmental (Pty) Ltd (hereinafter "Greenmined") to undertake the study needed. Greenmined has no vested interest in Invest in Property 99 (Pty) Ltd or the proposed project and hereby declares its independence as required by the EIA Regulations, 2014 (as amended 2017).

i) The EAP who prepared the report

Name of the Practitioner: Ms Sonette Smit (Senior Environmental Specialist)

Tel No: 021 851 2673 / 084 5855706

Fax No: 086 546 0579

E-mail address: sonette.s@greenmined.co.za

ii) Expertise of the EAP

(1) The qualifications of the EAP

(With evidence attached as **Appendix 1**)

Mrs. S Smit has fourteen years of experience in environmental legal compliance audits, (GIS) geographic information system, mining right and permit applications and applications for environmental authorisations & Water use applications. Full CV with proof of expertise is attached as Appendix 1.

(2) Summary of the EAP's past experience

(Attach the EAP's curriculum vitae as **Appendix 2**)

Sonette Smit is an Environmental Consultant with 14 years' experience in the environmental sector. She specialized the last 8 years in the mining sector where she conducted the mining related report and programs. She has also been involved in a number of other environmental and water use application projects where she compiled environmental management plans, environmental impact assessments, environmental audits, IWULA's/IWWMP's.



b) Description of the property

Farm Name:

- Whole farm of Abramsyskraal 175 RD
 - Portion 0 (Remaining Extent) of the farm Abramsyskraal 175
 - Portion 1 of the farm Abramsyskraal 175
 - Portion 2 (Remaining Extent) of the farm Abramsyskraal 175
 - Portion 3 of the farm Abramsyskraal 175
 - Portion 6 of the farm Abramsyskraal 175
 - Portion 8 of the farm Abramsyskraal 175
- 2. Whole farm of Annex-Naudesfontein 259 RD
 - Portion 0 (Remaining Extent) of the farm Annex-Naudesfontein 259
 - Portion 2 of the farm Annex-Naudesfontein 259
 - Portion 3 of the farm Annex-Naudesfontein 259
 - Portion 4 of the farm Annex-Naudesfontein 259
- 3. Whole farm of Beth-El-Pella 623 RD
 - Portion 0 (Remaining Extent) of the farm Beth-El-Pella 623
 - Portion 1 (Remaining Extent) of the farm Beth-El-Pella 623.
 - Portion 2 (Remaining Extent) of the farm Beth-El-Pella 623
 - Portion 4 of the farm Beth-El-Pella 623
 - Portion 6 of the farm Beth-El-Pella 623
 - Portion 7 of the farm Beth-El-Pella 623
- 4. Whole farm of Ebenezer 127 RD
 - Portion 0 (Remaining Extent) of the farm Ebenezer 127
 - Portion 1 of the farm Ebenezer 127
 - Portion 2 of the farm Ebenezer 127
- 5. Whole farm of Leeuwheuvel 262 RD
 - Portion 1 (Remaining Extent) of the farm Leeuwheuvel 262.
 - Portion 2 (Remaining Extent) of the farm Leeuwheuvel 262
 - Portion 4 of the farm Leeuwheuvel 262
 - Portion 5 of the farm Leeuwheuvel 262
 - Portion 7 (Remaining Extent) of the farm Leeuwheuvel 262.
 - Portion 8 of the farm Leeuwheuvel 262
- 6. Whole farm of Smithskraal 1519 RD
 - Portion 2 (Remaining Extent) of the farm Smithskraal 1519
 - Portion 4 of the farm Smithskraal 1519
 - Portion 5 of the farm Smithskraal 1519
 - Portion 7 of the farm Smithskraal 1519
 - Portion 9 of the farm Smithskraal 1519
 - Portion 12 (Remaining Extent) of the farm Smithskraal 1519
 - Portion 13 (Remaining Extent) of the farm Smithskraal 1519
 - Portion 15 of the farm Smithskraal 1519
 - Portion 17 of the farm Smithskraal 1519
 - Portion 18 of the farm Smithskraal 1519



	7. Whole farm of Thorburnton 106 RD		
	▶ Portion 0 of the farm Thorburnton 106 RD		
Application area (Ha)	20 207.3968 ha		
Magisterial district	Boshof (Lejweleputswa)		
Distance and direction			
from nearest town	and ±53 km west of Hertzogville.		
21 digit Surveyor			
	1. Abramsyskraal 175 RD:		
farm portion	F004000000017500000		
	F004000000017500001		
	F004000000017500002		
	F004000000017500003		
	F004000000017500006		
	► F004000000017500008		
	2. Annex-Naudesfontein 259 RD:		
	F0040000000025900000		
	F0040000000025900002		
	F0040000000025900003		
	► F0040000000025900004		
	3. Beth-El-Pella 623 RD:		
	► F0040000000062300000		
	► F0040000000062300001		
	► F0040000000062300002		
	► F0040000000062300004		
	► F0040000000062300006		
	► F0040000000062300007		
	4. Ebenezer 127 RD:		
	► F0040000000012700000		
	► F0040000000012700001		
	► F004000000012700002		
	5. Leeuwheuvel 262 RD:		
	F0040000000026200001		
	F0040000000026200001		
	F0040000000026200002		
	F0040000000026200004		
	F004000000026200005 F0040000000026200007		
	F0040000000026200007		
	1 0040000000020200000		
	6. Smithskraal 1519 RD:		
	F0040000000151900002		
	F0040000000151900004		
	► F0040000000151900005		
	► F0040000000151900007		



- F0040000000151900009
- F0040000000151900012
- F0040000000151900013
- F0040000000151900015
- ▶ F0040000000151900017
- F0040000000151900018
- 7. Thorburnton 106 RD:
 - ► F0040000000010600000

c) Locality map

(show nearest town, scale not smaller that 1:250000 as Appendix 3)

The requested map is attached as Appendix 3.

d) Description of the scope of the proposed overall activity

i) Listed and specified activities

Provide a plan drawn to a scale acceptable to the competent authority but not less than 1:10 000 that shows the location, and area (hectares) of all the aforesaid main and listed activities, and infrastructure to be placed on site and attach as **Appendix 4**

The Applicant, Invest in Property 99 (Pty) Ltd, applied for environmental authorisation to mine alluvial diamonds and gold from a 20 207.3968 ha area that extends over the properties as listed above within the Lejweleputswa municipal district of the Free State Province.

Even though the project application extends over a vast area, the Applicant proposes to divide the mining right footprint (hereinafter referred to as the "major area") into smaller mining areas of ±2 ha each (hereinafter referred to as the "minor areas") that will be positioned in between areas of agricultural importance. It is proposed that a maximum of six (6) minor areas will be mined at any given time. In other words, the total footprint to be disturbed by mining activities at any given time calculates to ±12 ha of the 20 207.3968 ha mining right area, upon which a mined-out minor area has to be rehabilitated prior to the opening of a subsequent minor area. This rehabilitation will also be done with consent from the landowner, prior to the reopening of the next area. The current project proposal will entail the disturbance of only 0.06% of the mining right area (major area) at any given time, as concurrent rehabilitation (strip-mining) is proposed.

Should the Applicant be issued with a mining right (MR) and the project commence, the principal mining activities is expected to include the following at each operational site (minor area):

- Site establishment;
- Stripping and stockpiling of topsoil of the mining area;
- Excavation and loading;
- Processing of gravel;



- Transport of concentrate to recovery plant;
- Backfilling of excavation;
- Rehabilitation of processing area;
- Sloping and landscaping upon closure of the site; and
- Replacing the topsoil and vegetating the disturbed areas.

Presently the preliminary layout of each operational site (minor area) is expected to include the following:

- Opencast excavation;
- Overburden stockpiles;
- Excavation and earthmoving equipment;
- Screens, conveyors and pans of the processing plant;
- Containers for administration, storage and workshop purposes;
- Mobile ablution facilities;
- Generators;
- Diesel depot (<80 m³);</p>
- Water winning and storage equipment;
- Settling pond; and
- Internal roads.

Upon commencement, the proposed project will trigger listed activities (see Table below) in terms of the National Environmental Management Act, 1998 (Act 107 of 1998) and the Environmental Impact Assessment Regulations 2014 (as amended 2017) and therefore requires an environmental impact assessment (EIA) that assess project specific environmental impacts and alternatives, consider public input, and propose mitigation measures, to ultimately culminate in an environmental management programme that informs the competent authority (Department of Mineral Resources and Energy) when considering the environmental authorisation.

See attached as Appendix 4 a copy of the preliminary site layout plan of the proposed mining activities.

Table 1: Listed and specified activities triggered by the associated mining activities

NAME OF ACTIVITY (All activities including activities not listed) (E.g. Excavations, blasting, stockpiles, discard dumps or dams, Loading, hauling and transport, Water supply dams and boreholes, accommodation offices, ablution, stores, workshops, processing plant, storm water control, berms, roads, pipelines, power lines, conveyors, etcetc.)	AERIAL EXTENT OF THE ACTIVITY Ha or m ²	LISTED ACTIVITY Mark with an X where applicable or affected.	APPLICABLE LISTING NOTICE (GNR 544, GNR 545 OR GNR 546)/NOT LISTED
Application for a mining right.	20 207.3968 ha	X	NEMA: GNR 517 Listing Notice 2 Activity 17



NAME OF ACTIVITY (All activities including activities not listed) (E.g. Excavations, blasting, stockpiles, discard dumps or dams, Loading, hauling and transport, Water supply dams and boreholes, accommodation offices, ablution, stores, workshops, processing plant, storm water control, berms, roads, pipelines, power lines, conveyors, etcetcetc.)	AERIAL EXTENT OF THE ACTIVITY Ha or m ²	LISTED ACTIVITY Mark with an X where applicable or affected.	APPLICABLE LISTING NOTICE (GNR 544, GNR 545 OR GNR 546)/NOT LISTED
,	(major area)		

NEMA: GNR 517 Listing Notice 2 Activity 17 (as amended):

Any activity including the operation of that activity which requires a mining right in terms of section 22 of the Mineral and Petroleum Resources Development Act, as well as any other applicable activity as contained in this Listing Notice, in Listing Notice 1 of 2014 or Listing Notice 3 of 2014, required to exercise the mining right.

Demarcation of the site with visible beacons.	±2 ha/minor area (12 ha maximum)	N/A	N/A
Site establishment.	±2 ha/minor area (12 ha maximum)	N/A	N/A
Stripping and stockpiling of topsoil of the mining area.	±2 ha/minor area (12 ha maximum)	Х	NEMA: GNR 517 Listing Notice 2 Activity 17
Excavation and loading	±900 m²/minor area (±5.4 ha)	Х	NEMA: GNR 517 Listing Notice 2 Activity 17
Processing of gravel	±1 ha/minor area (±6 ha)	Х	NEMA: GNR 517 Listing Notice 2 Activity 17
Transport of concentrate to recovery plant	Use of existing access roads, upgraded where necessary.	Х	NEMA: GNR 517 Listing Notice 2 Activity 17
Backfilling of excavation	±900 m²/minor area (±5.4 ha)	Х	NEMA: GNR 517 Listing Notice 2 Activity 17
Rehabilitation of processing area	±1 ha/minor area (±6 ha)	Х	NEMA: GNR 517 Listing Notice 2 Activity 17
Sloping and landscaping upon closure of the site	±2 ha/minor (12 ha maximum)	Х	NEMA: GNR 517 Listing Notice 2 Activity 17
Replacing the topsoil and vegetating the disturbed area	±2 ha/minor area (12 ha maximum)	Х	NEMA: GNR 517 Listing Notice 2 Activity 17

ii) Description of the activities to be undertaken

(Describe Methodology or technology to be employed, and for a linear activity, a description of the route of the activity)

The Applicant, Invest in Property 99 (Pty) Ltd, currently holds a prospecting right (FS 30/5/1/1/2/474 PR) over the proposed mining right application area, where the prospecting for alluvial diamonds is in progress. Owing to the prospecting outcome up until now, the Applicant applied for a mining right for the winning of alluvial diamonds and gold.



Should the MR be issued and the mining of alluvial diamonds and gold be allowed, the proposed project will comprise of activities that can be divided into three key phases (discussed in more detail below) namely the:

- (4) Site establishment/construction phase which will involve the demarcation of each minor area's boundaries and required buffer no-go zones pertaining to existing infrastructure and areas of significant importance (such as but not limited to watercourse, wetlands, Ecological Support Areas (ESA)) identified during the environmental impact assessment. Site establishment will further necessitate the clearing of vegetation, stripping and stockpiling of topsoil, and establishing site infrastructure.
- (5) Operational phase that is presently expected to entail the simultaneous mining of six (6) minor areas within the footprint of the major mining right area. The estimated footprint of a single minor area is proposed to be ±2 ha, meaning that the footprint of the operational areas will calculate to a maximum of ±12 ha at any given time (should all six minor areas be operational). The mining method to be implemented at each minor area will resemble the current prospecting invasive activities. Upon the prospecting and exploration of allowable (agreed to by the landowner) farm portions, the opencast and strip-mining method will be used to recover diamond bearing gravel that will be processed, upon which the concentrated product is transported to an off-site recovery plant.
- (6) Decommissioning phase which will include activities that can be divided into medium- and long term categories. In the medium term, rehabilitation will entail the continuous reinstatement of mined-out minor areas through the use of overburden and spoil material to backfill excavation pits, reinstatement of decommissioned processing areas, rehabilitation of settling ponds as well restoring eroded areas and the management of weeds and invasive plant species. In the long term, rehabilitation will comprise the reinstatement of all remaining disturbed areas (mining related) if any prior to the submission of a closure application to the Department of Mineral Resources and Energy (DMRE). The right holder will further be responsible for the seeding of all rehabilitated areas. Once the full mining area is rehabilitated, the mining right holder will be required to submit a closure application to the DMRE in accordance with section 43(4) of the MPRDA, 2002. The Closure Application will be submitted in terms of Regulation 62 of the MPRDA, 2002, and Government Notice 940 of NEMA, 1998.

As mentioned earlier, should the project be authorised the layout of the mining area (minor area) is expected to consist of the following:

- Opencast excavation;
- Overburden stockpiles;
- Excavation and earthmoving equipment;



- Screens, conveyors and pans of the processing plant;
- Containers for administration, storage and workshop purposes;
- Mobile ablution facilities;
- Generators;
- No Diesel depot (<80 m³);
- Water winning and storage equipment;
- Settling pond; and
- Internal roads.



PHASES OF THE PROJECT

(1) Site Establishment / Construction phase:

Upon the identification of allowable mining areas (in accordance with the surface use agreement), site establishment entails the demarcation of mining boundaries, clearance of vegetation (where necessary), and stripping and stockpiling of topsoil to establish mining related infrastructure, stockpile areas and the excavation zone as detailed below:

Demarcation of Mining Boundaries:

Pursuant to receipt of an Environmental Authorisation (EA) and Mining Right (MR), and prior to site establishment, the boundary of the mining area has to be demarcated. However, because of the vast size of the mining right footprint (20 207.3968 ha), the installation of beacons along the outer mining boundaries is deemed impractical. The Applicant therefore proposes to demarcate each operational minor area (±2 ha) as well as all specific areas of concern within, or within close proximity (100 m) to an operational minor area. Areas to be demarcated will include, but not be limited to, all "no-go" buffer zones identified during the EIA process, stockpile areas, excavations, processing areas, water storage and settling ponds.

Clearing of Vegetation:

Kimberley Thornveld (SVk4), Schmidtsdrif Thornveld (SVk6), and Highveld Alluvial Vegetation (AZa5) are potential vegetation types which are present alternatively may be present on site. The footprint area of the proposed mining right extends over an area extensively altered for agricultural purposes and although the natural vegetation was removed from the foremost portion of the earmarked footprint, areas with natural occurring vegetation are still present. In the circumstance the removal of vegetation (altered/natural) will be necessary to access the resource.

The draft environmental impact assessment report (DEIAR) will assess the terrestrial fauna and flora of the study area as part of the EIA process. The flora-part of the assessment will consider the various plant communities, inform on the occurrence of endangered plant communities and red data plant species, identify areas of concern to be excluded from the mining footprint, instruct on the management of red data species, identify the presence and distribution of threatened plants present in the study area, determine the impact that the proposed mining activity will have on the conservation status of natural vegetation in the mining area, and propose management and mitigation



measures for identified impacts. The intention is to minimize the removal of natural vegetation, and to in the end restore the footprint area to land suitable for agricultural purposes upon closure of each minor mining area, and ultimately the lapse of the mining right.

Topsoil Stripping:

It is proposed that topsoil removal will be restricted to the exact footprint of each minor area to be mined during the operational phase of the activity. The topsoil will be stockpiled at a designated signposted area within the boundary of each minor area to be replaced during the rehabilitation of the area. It will be part of the obligations of site management to prevent the mixing of topsoil heaps with overburden/other soil heaps. The complete Ahorizon (the top 100 – 200 mm of soil which is generally darker coloured due to high organic matter content) will be removed. If it is unclear where the topsoil layer ends the top 300 mm of soil will be stripped. The topsoil berm will measure a maximum of 1.5 m in height in order to preserve micro-organisms within the topsoil, which can be lost due to compaction and lack of oxygen.

Access Roads:

Presently it is proposed that access to the properties will be from the existing R708 and associated public roads branching from it. Within the mining boundary (major area), the Applicant will strive to make use of the existing farm roads as far as possible, however some new roads, or upgrading of existing roads will be required. Haul roads will be extended between the excavations and processing area within each minor area, and will be rehabilitated as part of the reinstatement of the footprint area (minor area). Road and traffic related detail will be discussed in the DEIAR.

Establishment of Site Infrastructure:

The detail with regard to site infrastructure and the supporting services will be discussed in the DEIAR. Currently, the proposed site infrastructure to be established within the footprint of each minor area is expected to consist of:

- Screens, conveyors and pans of the processing plant;
- Containers for administration, storage and workshop purposes;
- Mobile ablution facilities;
- Generators;
- Diesel depot (<80 m³);
- Water winning and storage equipment;



- · Settling pond; and
- Internal roads.

(2) Operational Phase

The mining method to be used, will resemble the current prospecting invasive activities implemented by the Applicant, as part of the approved prospecting right. Upon the prospecting and exploration of allowable (as per the surface use agreement once agreed upon) farm portions to determine the precise location and direction of the channels to be mined, the opencast and strip-mining method will be implemented to recover the alluvial diamond bearing gravel of the footprint area (minor area). After the removal of topsoil, excavators will open pits of ±350 m² that will vary in depth from 300 mm - 1.2 m depending on the presence of the diamondiferous gravel. The diamondiferous gravel will then be excavated and transported to the processing area where it will be fed into a scrubber and sizing screen. Excess sand will be removed, and the product will continue from the material conveyor to a stockpile, from where it will be fed into the washing pans. The concentrated product from the pans will be extracted into steel containers that will be loaded onto a truck and transported to an off-site recovery plant. The paddle from the washing pans will be pumped into the settling pond where excess water is allowed to evaporate. Oversized rock, sand and tailings will be used to refill the excavation and landscape the disturbed area (minor area) prior to the replacement of the previously stockpiled topsoil.

Should gold fines (placer deposits) be found at the recovery plant during the sorting process of the diamond concentrated, the Applicant will sell the mineral in accordance with relevant legislation. No additional activities/process will be required to win/extract gold from the proposed mining right area.

As mentioned earlier, it is proposed that six (6) minor areas will be operated simultaneously within the footprint of the mining right area (major area). The estimated footprint of a minor area will be ±2 ha, meaning that the unrehabilitated mining areas will calculate to ±12 ha (0.06% of the mining right area) at any given time. This rehabilitation will also be done with consent from the landowner, prior to the reopening of the next area.

The Applicant requested the mining right to be valid for a period of 30 years based on the vast size of the application area and the nature of the proposed activity being dependant on the presence and detection of diamondiferous gravel. The variability of alluvial diamond deposits in turn necessitate prospecting to precede mining activities, adding to the timeframe required to successfully exploit the resource present within the study area. In light of these



technicalities, and the fact that diamondiferous gravel requires constant pursuing, the Applicant expects the proposed project to extend over a 30 year period.

As mentioned earlier, currently the mining activities at each minor area are expected to entail the following:

- Site establishment;
- Stripping and stockpiling of topsoil of the mining area;
- Excavation and loading;
- Processing of gravel;
- Transport of concentrate to recovery plant;
- Backfilling of excavation;
- Rehabilitation of processing area;
- Sloping and landscaping upon closure of the site; and Replacing the topsoil and vegetating the disturbed areas.

(3) Decommissioning phase:

The closure objectives will be detailed in the Environmental Impact Assessment Report and Environmental Management Programme (EMPR), to be submitted as part of the application process for approval by the Department of Mineral Resources and Energy. As mentioned earlier rehabilitation will include activities to be divided into medium- and long term categories. In the medium term, rehabilitation will entail the continuous reinstatement of mined-out minor areas through the use of overburden and spoil material to backfill excavation pits, reinstatement of decommissioned processing areas, rehabilitation of settling ponds as well restoring eroded areas and the management of weeds and invasive plant species. In the long term, rehabilitation will comprise the reinstatement of all remaining disturbed areas (mining related) prior to the submission of a closure application to the Department of Mineral Resources and Energy (DMRE).

At this stage the following baseline rehabilitation actions are proposed from which a detailed Closure Plan will be developed (to be approved as part of the EIA process):

- Rehabilitation of all the disturbed surface areas shall entail landscaping, levelling, sloping, top dressing, land preparation, seeding (if required), and weed / alien clearing.
- All unwanted infrastructures, equipment, and other items used during the mining period will be removed from the site in accordance with section 44 of the MPRDA, 2002.



- Waste material of any description, including receptacles, scrap, rubble and tyres, will be removed entirely from the mining area and disposed of at a recognized landfill facility. It will not be permitted to be buried or burned on the site.
- The rehabilitation area will be cleared of weeds and invader plant species. Priority will be given to species regarded as Category 1a and 1b invasive species in terms of NEM:BA (National Environmental Management: Biodiversity Act 10 of 2004 and regulations applicable thereto).
- Final rehabilitation shall be completed within a period specified by the Regional Manager.

Once the full mining area was rehabilitated the mining right holder is required to submit a closure application to the Department of Mineral Resources and Energy in accordance with section 43(4) of the MPRDA, 2002 that states: "An application for a closure certificate must be made to the Regional Manager in whose region the land in question is situated within 180 days of the occurrence of the lapsing, abandonment, cancellation, cessation, relinquishment or completion contemplated in subsection (3) and must be accompanied by the prescribed environmental risk report". The Closure Application will be submitted in terms of Regulation 62 of the MPRDA, 2002, and Government Notice 940 of NEMA, 1998.

e) Policy and Legislative Context

Table 2: Applicable legislation and guidelines used to compile the report.

APPLICABLE LEGISLATION AND GUIDELINES USED TO COMPILE THE REPORT (a description of the policy and legislative context within which the development is proposed including an identification of all legislation, policies, plans, guidelines, spatial tools, municipal development planning frameworks and instruments that are applicable to this activity and are to be considered in the assessment process).	REFERENCE WHERE APPLIED
Conservation of Agricultural Resources Act, 1983 (Act No. 43 of 1983). Subdivision of Agricultural Land Act, 1970 (Act No. 70 of 1970).	Assessment of biophysical environment and current land use.
Diamonds Act, 1986 (Act No 56 of 1986) read together with applicable amendments thereto.	Selling of diamonds will be in accordance with this act.
Hazardous Substances Act, 1973 (Act 15 of 1973)	The mitigation measures proposed for the project



APPLICABLE LEGISLATION AND GUIDELINES USED TO COMPILE THE REPORT (a description of the policy and legislative context within which the development is proposed including an identification of all legislation, policies, plans, guidelines, spatial tools, municipal development planning frameworks and instruments that are applicable to this activity and are to be considered in the assessment process).	REFERENCE WHERE APPLIED
	take into account the HAS, 1973.
Land Use Planning Act, 2014 (Act No. 13 of 2014)	A town and regional planner has been appointed to investigate the relevance of this act to the proposed application.
Mine Health and Safety Act, 1996 (Act No. 29 of 1996) read together with applicable amendments and regulations thereto including relevant OHSA regulations.	The mitigation measures proposed for the site take into account the MHSA, 1996.
Mineral and Petroleum Resources Development Act, 2002 (Act No 28 of 2002) read together with applicable amendments and regulations thereto.	Application for a mining right. Reference number: FS 30/5/1/2/2/1077 MR
National Environmental Management Act,1998 (Act No. 107 of 1998) and the Environmental Impact Assessment Regulations, 2014 (as amended): NEMA: GNR 517 Listing Notice 2 Activity 17 (as amended): Any activity including the operation of that activity which requires a mining right in terms of section 22 of the Mineral and Petroleum Resources Development Act, as well as any other applicable activity as contained in this Listing Notice, in Listing Notice 1 of 2014 or Listing Notice 3 of 2014, required to exercise the mining right.	Application for environmental authorisation. Reference number: FS30/5/1/2/2/10077MR
National Environmental Management: Air Quality Control Act, 2004 (Act No. 39 of 2004) read together with applicable amendments and regulations thereto specifically the National Dust Control Regulations, GN No R827.	The mitigation measures proposed for the project take into account the NEM:AQA, 2004 and the National Dust Control Regulations.
National Environmental Management: Biodiversity Act, 2004 (Act No. 10 of 2004) read together with applicable amendments and regulations thereto.	Assessment of biophysical environment.



APPLICABLE LEGISLATION AND GUIDELINES USED TO COMPILE THE REPORT (a description of the policy and legislative context within which the development is proposed including an identification of all legislation, policies, plans, guidelines, spatial tools, municipal development planning frameworks and instruments that are applicable to this activity and are to be considered in the assessment process).	REFERENCE WHERE APPLIED
National Environmental Management: Waste Act, 2008 (Act No. 59 of 2008) read together with applicable amendments and regulations thereto. NEM:WA, 2008: National norms and standards for the storage of waste (GN 9260).	The mitigation measures proposed for the site take into account the NEM:WA, 2008.
National Heritage Resources Act, 1999 (Act No. 25 of 1999)	Assessment of the cultural and heritage environment.
National Road Traffic Act, 1996 (Act No. 93 of 1996)	The mitigation measures proposed for the project take into account the NRTA, 1996.
National Water Act, 1998 (Act No. 36 of 1998) read together with applicable amendments and regulations thereto. Department of Water Affairs and Forestry Best Practice Guideline Series (2007).	A water use licence application will be submitted to the Department of Water and Sanitation in terms the National Water Act, 1998 (Act No. 36 of 1998).
Precious Metals Act, 2005 (Act No. 37 of 2005) read together with applicable amendments and regulations thereto.	Selling of gold will be in accordance with this act.
Public Participation Guideline in terms of the NEMA EIA Regulations.	The guidelines were used during the public participation process.
The South African Constitution.	To be upheld throughout the EIA assessment, planning-, construction-, operational- and decommissioning phases.

f) Need and desirability of the proposed activities

(Motivate the need and desirability of the proposed development including the need and desirability of the activity in the context of the preferred location).



Agriculture and mining are the leading form of income and employment along the south, south-western and western reaches of the Free State Province, extending into the Northern Cape Province. Moreover, the prospecting/mining of alluvial diamonds along the banks of the Vaal River has shown renewed fervour since 1997. The Applicant, Invest in Property 99 (Pty) Ltd, holds a prospecting right (FS30/5/1/1/2/474PR) over thirty-six properties along the south-eastern bank of the Vaal River within the Lejweleputswa municipal district, and applied for a mining right for the winning of diamonds (alluvial) and gold (placer deposits) over a matching footprint.

The prospecting results (to date) have shown that the prospecting area has a high potential to yield diamondiferous gravel. Prospecting has however also shown that the presence of diamondiferous gravel is highly variable and cannot be projected based on the amount of prospecting done to date. The Applicant therefore desires the proposed mining right to incorporate the entire prospecting right area as this will allow additional time for prospecting and mining of the resource within the remaining footprint. The primary goal of the proposed mining operation will be the winning of alluvial diamonds. However, since the presence of gold fines, within the diamondiferous gravel, was established the Applicant included gold as a commodity to the mining right application. Should the recovery plant procure gold fines (placer deposits) while sorting the diamond concentrated, the Applicant will sell the mineral in accordance with relevant legislation. No additional activities/process will be required to win/extract gold from the proposed mining right area. Gold finds will be exclusively reliant on the presence of diamondiferous gravel, is expected to be capricious, and will therefore be treated as a derivative with the presence/absence thereof not affecting the feasibility of the proposed project.

The proposed labour component of the operation is approximately 30 employees per minor area including management. This calculates to approximately 180 employees to be employed should six minor areas operate simultaneously. In terms of the Social and Labour Plan to be approved as part of the proposed mining right application, the Applicant has an obligation to contribute to Human Resource Development and Local Economic Development (LED).

The primary objective of the Human Resource Development and Social Programme is to focus on strategic development initiatives, within pockets of the workforce, rather than a blanket training initiative for all employees. The objectives of the skills development plans are as follows:

- Ensure that selected employees have the ongoing skills required for successful continuation of the mining operations (workplace skills).
- To implement plans to ensure succession of management and career development is achieved through the identification of talent and development of the identified talent.
- ▶ Develop plans to provide all employees with both life skills and portable skills that they may need either upon closure of the mine or should they choose to leave the employment of the mine.



Provide ABET training to ensure all employees have the opportunity to obtain an education level of at least ABET 4.

It is proposed that the 180 employees will support approximately 576 dependents, taking into account that each household contains an average of 3.2 persons. Due to the fact that most of the employees reside within the Tokologo Local Municipality, it is fair to presume that the majority of monthly earned salaries will be spent in the local area. Indirectly, through the payment for services and suppliers the mine will also support employment of the procurement partners. In addition thereto, the operation will contribute to the local economy of the area through the implementation of a Local Economic Development project identified by and agreed with the Tokologo Local Municipality.

The Applicant will draw up a surface use agreement with the property owners prior to commencement of any mining activities. The Applicant must (amongst others) will take the farming activities into account and prospecting operations is not allowed to affect the rights of the landowner to conduct its farming and business activities on the property. The Applicant also propose to use the access roads as agreed with the landowner from time to time. The proposal furthermore restricts the prospecting of any part of the property used for cultivation, by the irrigation pivots and/or orchards unless the landowner has granted written permission to the right holder.

Should the mining right be issued, the Applicant committed to enter a surface use agreement with every property owner, honouring the commitment to mine only in areas as agreed with the landowner that does not extend over pivots or orchards or impede farming/business activities. In light of this arrangement, the project proposal allows for the combined land use (agriculture and mining) of the earmarked properties as mining will take place in between the agricultural active areas (pivots, orchards etc.) even though this reduces the available mining area to ±35% of the 20 207.3968 ha application area. Should the MR application be approved it will allow property owners the opportunity of supplementing and diversifying their property's income through compensation paid to them by the Applicant.

g) Period for which the environmental authorization is required

The Applicant requested that the Environmental Authorisation (EA) be valid for the duration of the mining right (at least 30 years).



h) Description of the process followed to reach the proposed preferred site.

NB!! This section is not about the impact assessment itself, It is about the determination of the specific site layout having taken into consideration (1) the comparison of the originally proposed site plan, the comparison of that plan with the plan of environmental features and current land uses, the issues raised by interested and affected parties, and the consideration of alternatives to the initially proposed site layout as a result.

i) Details of all alternatives considered

With reference to the site plan provided as Appendix 4 and the location of the individual activities on site, provide details of the alternatives considered with respect to:

- (a) the property on which or location where it is proposed to undertake the activity;
- (b) the type of activity to be undertaken;
- (c) the design or layout of the activity;
- (d) the technology to be used in the activity;
- (e) the operational aspects of the activity; and
- (f) the option of not implementing the activity

Site Alternative 1 (S1) (Preferred Alternative): Site Alterative 1 entails the mining of an area that corresponds with the approved prospecting right (FS30/5/1/1/2/474PR), currently held by the Applicant, within the boundaries of the following GPS coordinates:

Table 3: GPS coordinates of the proposed mining footprint area.

	SITE ALTERNATIVE 1 (PREFERRED AND ONLY SITE ALTERNATIVE)				
NO	DEGREES MINUTES SECONDS (DMS)	DECIMAL DEGREES (DD)			
А	28°00'04.324"S; 25°06'13.939"E	-28.001201°S; 25.103872°E			
В	28°00'46.228"S; 25°09'38.239"E	-28.012841°S; 25.160622°E			
С	28°02'13.978"S; 25°11'40.394"E	-28.037216°S; 25.194554°E			
D	28°03'31.928"S; 25°11'52.220"E	-28.058869°S; 25.197839°E			
E	28°05'47.191"S; 25°11'11.922"E	-28.096442°S; 25.186645°E			
F	28°07'05.725"S; 25°10'43.504"E	-28.118257°S; 25.178751°E			
G	28º06'04.964"S; 25º09.53.917"E	-28.101379°S; 25.164977°E			
Н	28°06'44.208"S; 25°09'10.087"E	-28.112280°S; 25.152802°E			
J	28°05'13.070"S; 25°07'44.828"E	-28.086964°S; 25.129119°E			
K	28°08'12.775"S; 25°08'33.133"E	-28.136882°S; 25.142537°E			
L	28°08'59.982"S; 25°04'34.144"E	-28.149995°S; 25.076151°E			
M	28º10'20.611"S; 25º01'38.111"E	-28.172392°S; 25.027253°E			



SITE ALTERNATIVE 1 (PREFERRED AND ONLY SITE ALTERNATIVE)					
NO	DEGREES MINUTES SECONDS (DMS)	DECIMAL DEGREES (DD)			
N	28º10'20.064"S; 25º00'15.642"E	-28.172240°S; 25.004345°E			
Р	28º08'53.707"S; 25º00'06.379"E	-28.148252°S; 25.001772°E			
Q	28º04'36.534"S; 25º01'37.913"E	-28.076815°S; 25.027198°E			
R	28°00'58.770"S; 25°06'21.056"E	-28.016325°S; 25.105849°E			
S	28º01'02.226"S; 25º06'27.119"E	-28.017285°S; 25.107533°E			
Т	28°00'53.546"S; 25°06'24.264"E	-28.014874°S; 25.106740°E			

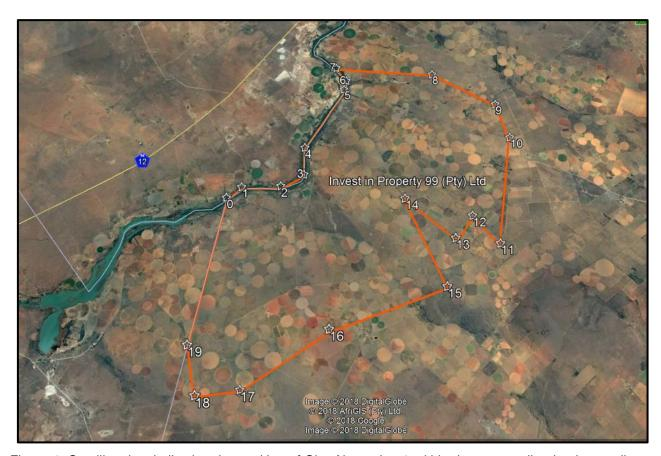


Figure 1: Satellite view indicating the position of Site Alternative 1 within the surrounding landscape (image obtained from Google Earth)

Site Alternative 1 was identified during the planning phase by the Applicant and project team, as the preferred and only viable site alternative based on the evaluation of the prospecting results and due to the following:



- The prospecting results (to date) have shown that the prospecting footprint area has a high potential to yield diamondiferous gravel. Prospecting has however also shown that the presence of diamondiferous gravel is highly variable and cannot be projected based on the amount of prospecting done to date. The Applicant therefore desires the proposed mining right to incorporate the entire prospecting right area as this will allow additional time for prospecting and mining of the resource within the remaining footprint.
- Although a site alternative for the major mining area (20 207.3968 ha) is not deemed viable, site alternatives are possible within the boundary of the major mining area, as the minor areas (±2 ha) will be moved in between areas of agricultural importance, buffer zones and no-go areas, and any other sensitive areas identified during the EIA process. Exclusion areas will be defined in the environmental impact assessment report.

Should viable site alternatives be identified during the EIA process, the project team will heed the suggestions, and investigate the possible implementation thereof. Such site alternatives (if identified) will be discussed in detail in the draft EIAR to be distributed for public comments.

Project Alternative 1 (PA1) (Preferred Project Alternative): Project Alterative 1 entails the winning of alluvial diamonds and gold from minor areas (±2 ha) to be operated within the footprint of the major footprint area (20 207.3968a). The current project alternative proposes the simultaneous operation of six (6) minor areas through opencast and strip-mining methods, with the concentrate, recovered at the processing plant, transported to an off-site recovery plant. The operation of all minor areas will be in accordance with the conditions of a surface use agreement to be signed by the Applicant and landowner prior to the commencement of mining. PA1 entails the disturbance of ±0.06% of the proposed footprint area at any given time as concurrent rehabilitation is proposed.

Additional project alternatives can be considered during the EIA process as supplementary information is obtained, and the stakeholders and I&AP's contribute their knowledge towards the proposed project.

Technology/Design Alternatives: As with the project alternatives, technology and design alternatives will be considered during the EIA process and discussed in the DEIAR. The following technology/design principles will be considered by the Applicant and project team:

- ▶ The use of permanent infrastructure as opposed to temporary infrastructure;
- The processing of the concentrate at a remote recovery plant opposed to the use of a locally established plant.



No-go Alternative: The no-go alternative entails no change to the *status quo* and is therefore a real alternative that needs to be considered. In the event that the no-go alternative is implemented the land use of the area will remain that of agriculture, crop production, and game/livestock farming with the diamond and gold resources unmined. Amongst others, the socio-economic impact of mining on current, and future land uses of the study area will be compared to the *status quo* and will be considered as part of the EIA process, and discussed in the DEIAR.

ii) Details of the Public Participation Process Followed

Describe the process undertaken to consult interested and affected parties including public meetings and one on one consultation. NB the affected parties must be specifically consulted regardless of whether or not they attended public meetings. (Information to be provided to affected parties must include sufficient detail of the intended operation to enable them to assess what impact the activities will have on them or on the use of their land.

During the initial public participation process the stakeholders and I&AP's were informed of the project by means of notifications that were sent directly to the contact persons. A thirty-day commenting period, ending **no later than close of business at 17:00 on 15 August 2023**, will be allowed for comments. The following table provides a list of the I&AP's and stakeholders that were informed of the project:

Table 4: List of stakeholders and I&AP's that were informed of the project and availability of the DSR.

	LANDOWNERS
Mr JN Fourie	Portion 0 (Remaining Extent) of the farm Abramsyskraal 175
Wesruim Boerdery (Pty) Ltd	Portion 1 of the farm Abramsyskraal 175 Portion 3 of the farm Abramsyskraal 175 Portion 12 (Remaining Extent) of the farm Smithskraal 1519 Portion 0 of the farm Thorburnton 106
Yorkagric (Pty) Ltd	Portion 2 (Remaining Extent) of the farm Abramsyskraal 175 Portion 6 of the farm Abramsyskraal 175
Seriso 654 (Pty) Ltd	Portion 8 of the farm Abramsyskraal 175
VTV Boerdery (Pty) Ltd	Portion 0 (Remaining Extent) of the farm Annex-Naudesfontein 259 Portion 2 of the farm Annex-Naudesfontein 259 Portion 3 of the farm Annex-Naudesfontein 259 Portion 4 of the farm Annex-Naudesfontein 259
Republic of South Africa	Portion 0 (Remaining Extent) of the farm Beth-El-Pella 623



	LANDOWNERS
Laucob Boerdery CC	Portion 1 (Remaining Extent) of the farm Beth-El-Pella 623 Portion 2 (Remaining Extent) of the farm Beth-El-Pella 623 Portion 4 of the farm Beth-El-Pella 623 Portion 7 of the farm Beth-El-Pella 623 Portion 2 (Remaining Extent) of the farm Leeuwheuvel 262
Mr. & Mrs WA Fourie	Portion 6 of the farm Beth-El-Pella 623
Agrivan Farming (Pty) Ltd	Portion 0 (Remaining Extent) of the farm Ebenezer 127
Falkirk Estates (Pty) Ltd	Portion 1 of the farm Ebenezer 127
Callender-Easby Trust	Portion 2 of the farm Ebenezer 127
Leeuwheuvel Boerdery (Pty) Ltd	Portion 1 (Remaining Extent) of the farm Leeuwheuvel 262 Portion 4 of the farm Leeuwheuvel 262 Portion 5 of the farm Leeuwheuvel 262
Peace Haven Trust	Portion 7 (Remaining Extent) of the farm Leeuwheuvel 262
Mr CP Laubscher	Portion 8 of the farm Leeuwheuvel 262
Tilba Estate (Pty) Ltd	Portion 2 (Remaining Extent) of the farm Smithskraal 1519 Portion 7 of the farm Smithskraal 1519
Aqua Boerdery (Pty) Ltd	Portion 4 of the farm Smithskraal 1519 Portion 9 of the farm Smithskraal 1519
Ivanco Invest (Pty) Ltd	Portion 5 of the farm Smithskraal 1519 Portion 17 of the farm Smithskraal 1519
Adriaan Hendrik de Beer Testamentêre Trust	Portion 13 (Remaining Extent) of the farm Smithskraal 1519
Belle Rive Properties (Pty) Ltd	Portion 15 of the farm Smithskraal 1519 Portion 18 of the farm Smithskraal 1519



SURROUNDING LANDOWNERS & INTERESTED AND AFFECTED PARTIES		
Haib Systems Trading 04 Trading (Pty) Ltd	Portion 0 (Remaining Extent) of the farm Catharina 44 Portion 8 of the farm Catharina 44	
Submac Plant CC	Portion 0 of the farm Onrust 332	
Mr. PJ Roos	Portion 2 (Remaining Extent) of the farm Uitkyk 342	
Abwena Boerdery (Pty) Ltd	Portion 4 (Remaining Extent) of the farm Cawoods Hope 324	
Callender-Easby Trust	Portion 0 (Remaining Extent) of the farm Vryheid 663 Portion 2 of the farm Vryheid 663	
Laucob Boerdery CC	Portion 3 of the farm Vryheid 663	
Leeuwheuvel Boerdery (Pty) Ltd	Portion 1 of the farm Vryheid 663 Portion 1 (Remaining Extent) of the farm Overschot 496 Portion 4 of the farm Overschot 496	
Mr. H Esterhuyse	Portion 1 of the farm Buitenhoop 333	
Mr. PJ Esterhuyse	Portion 2 of the farm Buitenhoop 333	
VTV Bemarking (Pty) Ltd	Portion 0 (Remaining Extent) of the farm Buitenhoop 333 Portion 0 of the farm Annex-Naudesfontein 1618 Portion 2 of the farm Naudesfontein 263	
Tilba Estate (Pty) Ltd	Portion 0 (Remaining Extent) of the farm Naudesfontein 263	
Callavista (Pty) Ltd	Portion 0 of the farm Vaal-laagte 274 Portion 0 of the farm Holpan 260	
Ivanco Invest (Pty) Ltd	Portion 0 of the farm Concordia 933 Portion 0 of the farm Pontrift 404 Portion 0 (Remaining Extent) of the farm Schoolplaats Annex 4	
Sanet Nel Trust	Portion 3 of the farm Pandam 467	



Uys Familie Boerdery (Pty) Ltd

Portion 0 (Remaining Extent) of the farm Ganna Vlakte 19

STAKEHOLDERS

- Department of Economic Small Business Development, Tourism and Environmental Affairs (DETEA);
- Department of Public Works and Infrastructure (PWI);
- Department of Agriculture and Rural Development (DARD);
- Department of Labour (DoL);
- Department of Police, Roads and Transport (DPRT);
- Department of Water and Sanitation (DWS);
- Lekwa-Teemane Local Municipality (LRLM);
- Tokologo Local Municipality (TLM);
- Tokologo Local Municipality ward councillor (Ward 8);
- Lejweleputswa District Municipality (LDM);
- ▶ Fskom
- South African Heritage Resources Agency (SAHRA)

An advertisement was placed in the Noordkaap Bulletin on 13 August 2023 and on-site notices that were placed at conspicuous places on 13 August 2023.

The application for a mining right (together with supporting documentation) as well as the application for an environmental authorisation were uploaded simultaneously onto the SAMRAD system on 14 June 2023. DMRE acknowledged receipt of the application on 5 July 2023, and the project was assigned with FS 30/5/1/2/2/10077 MR as reference number.

In compliance with the timeframes stipulated in the EIA Regulations, 2014 (as amended by GNR 326 effective 7 April 2017) the Draft Scoping Report (DSR) was compiled to allow perusal of the report by the I&AP's and stakeholders listed above. A notification letter inviting comments as well as invitation to a public meeting on the DSR over a 30-days commenting period (ending 15 August 2023), was sent to the landowners, neighbouring landowners, stakeholders, and any other I&AP's that may register on the project. A 30-day commenting period, ending 15 Augustus 2023, was allowed for perusal of the documentation and submission of comments. No response for attending the public meeting was received. Comments or response received on the DSR were incorporated into the Final Scoping Report to be submitted to DMRE for decision making.

Comments or response received on the DSR were incorporated into the Final Scoping Report to be submitted to DMRE for decision making. Upon approval of the Final Scoping Report the Draft Environmental Impact Assessment Report will be compiled and circulated for public comment for a 30-day commenting period. The comments received on the draft EIA & EMPR will be incorporated into the final EIA & EMPR to be submitted for decision making to DMRE.

iii) Summary of issues raised by I&Aps

(Complete the table summarizing comments and issues raised, and reaction to those responses)

Table 5: Summary of issues raised by I&AP's and stakeholders.

Interested and Affected Parties List the names of persons consulted in this column, and Mark with an X where those must be consulted were in fact consulted		Date Comments Received	Issues raised	EAP's response to issues raised by the Applicant
AFFECTED PARTIES		-	-	-
Landowner/s	X	-	-	-
Mr JN Fourie	Χ	No comments r	eceived from the landowner to date to be added to the	final scoping report.
Portion 0 (Remaining Extent) of Abramsyskraal 175				
Wesruim Boerdery (Pty) Ltd Portion 1 of Abramsyskraal 175 Portion 3 of Abramsyskraal 175 Portion 12 (Remaining Extent) of the farm Smithskraal 1519 Portion 0 of Thorburnton 106	X	Comments rece	eived from Malan Scholes Attorneys see below.	
Yorkagric (Pty) Ltd Portion 2 (Remaining Extent) of Abramsyskraal 175 Portion 6 of Abramsyskraal 175	X	No comments r	eceived from the landowner to date to be added to the	final scoping report.
Seriso 654 (Pty) Ltd Portion 8 of Abramsyskraal 175	Х	No comments r	eceived from the landowner to date to be added to the	final scoping report.



		·
 VTV Boerdery (Pty) Ltd Portion 0 (Remaining Extent) of Annex-Naudesfontein 259 Portion 2 of Annex-Naudesfontein 259 Portion 3 of Annex-Naudesfontein 259 Portion 4 of Annex-Naudesfontein 259 	X	No comments received to date to be added to the final scoping report.
Republic of South Africa Portion 0 (Remaining Extent) of Beth-El-Pella 623	Х	No comments received to date to be added to the final scoping report.
Laucob Boerdery CC Portion 1 (Remaining Extent) of Beth-El-Pella 623 Portion 2 (Remaining Extent) of Beth-El-Pella 623 Portion 4 of Beth-El-Pella 623 Portion 7 of Beth-El-Pella 623 Portion 2 (Remaining Extent) of Leeuwheuvel 262	х	No comments received to date to be added to the final scoping report.
Mr. & Mrs WA Fourie Portion 6 of Beth-El-Pella 623	Х	No comments received to date to be added to the final scoping report.
Agrivan Farming (Pty) Ltd	х	Comments received from Malan Scholes Attorneys see below.



Portion 0 (Remaining Extent) of Ebenezer 127		
Falkirk Estates (Pty) Ltd	х	Comments received from Malan Scholes Attorneys see below.
Portion 1 of Ebenezer 127		
Callender-Easby Trust	Х	No comments received to date to be added to the final scoping report.
Portion 2 of Ebenezer 127		
Leeuwheuvel Boerdery (Pty) Ltd	Х	Comments received from Malan Scholes Attorneys see below.
 Portion 1 (Remaining Extent) of Leeuwheuvel 262 Portion 4 of Leeuwheuvel 262 Portion 5 of Leeuwheuvel 262 		
Peace Haven Trust	Х	No comments received to date to be added to the final scoping report.
Portion 7 (Remaining Extent) of Leeuwheuvel 262		
Mr CP Laubscher	Х	No comments received to date to be added to the final scoping report.
Portion 8 of Leeuwheuvel 262		
Tilba Estate (Pty) Ltd	х	Comments received from Malan Scholes Attorneys see below.



 Portion 2 (Remaining Extent) of Smithskraal 1519 Portion 7 of Smithskraal 1519 				
Aqua Boerdery (Pty) Ltd Portion 4 of Smithskraal 1519 Portion 9 of Smithskraal 1519	Х	Comments received	ed from Malan Scholes Attorneys see below.	
Ivanco Invest (Pty) Ltd Portion 5 of Smithskraal 1519 Portion 17 of Smithskraal 1519	X	Comments received	ed from Malan Scholes Attorneys see below.	
Adriaan Hendrik de Beer Testamentêre Trust Portion 13 (Remaining Extent) of Smithskraal 1519	Х	13 July 2023	In reply to your email, I wish to inform you that Invest in Property 99 (Pty Ltd) no longer hold any Prospecting or Mining Rights on Subdivision 13 of the farm Smithskraal 1519. A letter from the Department of Mineral Resources and Energy to confirm this fact, is hereby attached. Kindly remove this property from your list.	The contents of your email are noted and will be included in the Final Scoping Report for further perusal by DMRE. We trust you find the above in order.
Belle Rive Properties (Pty) Ltd Portion 15 of Smithskraal 1519 Portion 18 of Smithskraal 1519	Х	No comments rece	eived to date to be added to the final scoping report.	



		Х	14 August 2023	ISSUES RA	AISED INCL	LUDING EAP RESPONSE IN BULLETS
Malan	Scholes Attorneys representing:		2023	RE: COMM	ENTS IN R	ESPECT OF THE DRAFT SCOPING REPORT BY INVEST IN PROPERTY 99
	Agrivan Farming Proprietary Limited, owner of the remaining extent of the farm Ebenezer 127 RD;			PROPRIET. TERMS OF	ARY LIMIT THE NATI ARTMENT	TED FOR AN APPLICATION FOR AN ENVIRONMENTAL AUTHORISATION IN IONAL ENVIRONMENTAL MANAGEMENT ACT, 107 OF 1998, AS AMENDED, OF MINERAL RESOURCES AND ENERGY REFERENCE NUMBER: FS
•	Falkirk Estate Proprietary Limited, owner of portion 1 of the farm Ebenezer 127 RD;			The above ito your com		vell as letter received from you dated 14 August 2023 refers. Please see responses and below:
	Leeuwheuwel Boerdery Proprietary Limited, owner of portions 1, 4 and 5 of the farm Leeuwheuvel 262 RD;			1	Introduc	tion
	Aqua Boerdery Proprietary Limited, owner of portions 9, 4 and the remaining extent of portion 4 of the			1.1	We	act for –
•	farm Smithskraal 1519 RD; Tilba Estate Proprietary Limited, owner of portions 2 and 7 of the			1.1.	1	Agrivan Farming Proprietary Limited, owner of the remaining extent of the farm Ebenezer 127 RD;
•	farm Smithskraal 1519 RD; Wesruim Boerdery Proprietary			1.1.	2	Falkirk Estate Proprietary Limited, owner of portion 1 of the farm Ebenezer 127 RD;
	Limited, owner of the farms Abramsyskraal 175 RD, Thorburnton 106 RD and of Portion			1.1.	3	Leeuwheuwel Boerdery Proprietary Limited, owner of portions 1, 4 and 5 of the farm Leeuwheuvel 262 RD;
	12 of the farm Smithskraal 1519 RD; and;			1.1.	4	Aqua Boerdery Proprietary Limited, owner of portions 9, 4 and the remaining extent of portion 4 of the farm Smithskraal 1519 RD;
	Ivanco Invest Proprietary Limited, owner of portion 5 of the farm			1.1.	5	Tilba Estate Proprietary Limited, owner of portions 2 and 7 of the farm Smithskraal 1519 RD;
	Smithskraal 1519 RD			1.1.	6	Wesruim Boerdery Proprietary Limited, owner of the farms Abramsyskraal 175 RD, Thorburnton 106 RD and of Portion 12 of the farm Smithskraal 1519 RD; and;



1.1.7 Ivanco Invest Proprietary Limited, owner of portion 5 of the farm Smithskraal 1519 RD,
(collectively, our "Clients").
Noted,
1.2 We refer to your email dated 13 July 2023 ("13 July Email") which referred to the draft Scoping Report ("Draft Scoping Report") by Greenmined Environmental Proprietary Limited ("Greenmined") prepared on behalf of Invest in Property 99 Proprietary Limited ("Invest in Property 99" or the "Applicant"),
pursuant to its application for environmental authorisation ("EA Application") in terms of part 3 of Chapter 4 of the Environmental Impact Assessment Regulations, 2014 (GNR 982 of 8 December 2014), as amended ("EIA Regulations"), published in terms of the provisions of the National Environmental Management Act, 107 of 1998, as amended ("NEMA"). A copy of the 13 July Email is attached hereto as Annexure "A".
The EA Application relates to Invest in Property 99's application for a mining right in accordance with the provisions of section 22 of the Mineral and Petroleum Resources Development Act, 28 of 2002, as amended, bearing Department of Mineral Resources and Energy ("DMRE") reference number: FS 30/5/1/2/2/10077 MR ("MR Application"), for "Gold Ore and Diamonds (Alluvial)" in respect of the farms Abrahamsykraal 175, Annex-Naudesfontein 259, Beth el Pella 626, Leeuwheuvel 262 and Smithskraal 1519, situated in the Magisterial District of Boshof. The DMRE accepted the Applicant's MR Application on 3 July 2023, a copy of the letter ("Acceptance Letter") is attached hereto as Annexure "B".
1.4 Our Clients' properties, as listed in paragraph 1.1 above, are subject to the EA Application and MR Application submitted by Invest in Property 99.
The purpose of this letter is to provide comments, in terms of regulation 43 of the EIA Regulations, by our Clients, in the form of an objection and to bring specific issues to the attention of, <i>inter alia</i> , Greenmined and the DMRE, which are significant issues in respect of the EA Application. Our Clients' comments and objections are set out in paragraph 2 below.
▶ 1.2 – 1.5 is noted,



1.6	Our Clients' current use of the Properties
	ients undertake farming activities on the properties listed in paragraph 1.1 above. The include, but are not limited to the following –
1.6.1.1	more than 60% of the potato seed production of South Africa;
1.6.1.2	Mixed arable farming: onions, maize, and wheat;
1.6.1.3	pecan orchards; and
1.6.1.4	cattle and livestock production.
1.6.2	The Applicant's intended mining activities on our Clients properties will, without question, have a serious and irreversible impact on food security in South Africa, beyond the scale merely of the properties of our Clients. The significance of this cannot be overstated.
■ 1.6 is note	ed,
2 Com	nments and Objections in respect of the EA Application
2.1	Premature submission of the EA Application
2.1.1	According to the Applicant's Draft Scoping Report, the EA Application was lodged by the Applicant on 14 June 2023 and page 36 of the Draft Scoping Report specifically states that –
	for a mining right (together with supporting documentation) as well as the application for authorisation were uploaded simultaneously onto the SAMRAD system on 14 June sis]."



2.1.2	It is necessary to point out that the EIA Regulations were amended by GN 517 of 11 June 2021, prior to the Applicant's submission of its EA Application.
2.1.3	In terms of regulation 16(1)(b)(ix) of the EIA Regulations, the Applicant's EA Application had to be accompanied by "proof of acceptance of an application for any right, permission, permit or consent in terms of the Mineral and Petroleum Resources Development Act, 2002, where the application is a mining application".
2.1.4	Regulation 16(2)(a) of the EIA Regulations goes further to state that $-$ "(2) [A]n applicant for an environmental authorisation may $-$
	(a) where applicable, <u>only be submitted after the acceptance of an application for any right</u> , permission, permit or consent in terms of the Mineral and Petroleum Resources Development Act, 2002;
	(b) [our emphasis]."
2.1.5	The EIA Regulations therefore clearly provide that the Applicant could only submit its EA Application after its MR Application had been accepted by the Regional Manager.
2.1.6	However, it is evident from the Acceptance Letter which is attached hereto as Annexure "B" that the DMRE only accepted the Applicant's MR Application on 3 July 2023, some 19 days after the submission of the Applicant's EA Application.
2.1.7	In light of the above, it is clear that the Applicant has failed to comply with the provisions of regulation 16 of the EIA Regulations. Accordingly, it is our view that the EA Application must be withdrawn and resubmitted by following the appropriate procedure provided for in the EIA Regulations. In the event that the DMRE disagrees with our view (which we believe is unlikely), we submit that a decision by the DMRE to approve the EA Application will be unlawful.
application, in	at the EIA Regulations were amended prior to the submission of the mining right which amendment proof of acceptance of the application is required prior to the an environmental authorisation application.



Regulations, the prarequires the simultaneous of a mining right appropriate authorisation applicant is the	the application was submitted 3 days after the amendment of the EIA actical submission of such an application on the DMRE's SAMRAD portal neous submission of an environmental authorisation application. Yet, to this as submission of an environmental authorisation application is required as part polication on the SAMRAD portal. MRE confirms in clause 3 of its acceptance letter that the environmental action is considered completed by this acceptance letter. Arefore of the view that it complied with the provisions of Regulation 16 and the EA application must be withdrawn and resubmitted is unfounded.
	d misleading information ndowner engagement and consent
2.2.1.1	The Applicant states on page 28 of the Scoping Report that "the Applicant entered into a surface use agreement with the property owners when the prospecting right (FS30/5/1/1/2/474PR) was issued" and goes further to state that "[s]hould the mining right be issued, the Applicant committed to renew the said surface use agreement with every property owner, honouring the commitment to mine only in areas as agreed with the landowner that does not extend over pivots or orchards or impede farming/business activities".
2.2.1.2	We wish to record that none of our Clients have entered into any agreements with the Applicant. The statements referred to in paragraph 2.2.1.1 above are clearly false and aimed at misleading the DMRE, as these statements create the impression that the Applicant has obtained the consent of all the landowners, including our Clients, and conducted extensive engagements with our Clients.
2.2.1.3	For the avoidance of doubt, it is recorded that our Clients, as affected landowners, do not consent to the EA Application and strongly object thereto.



Use Agreem meetings we	neetings were held with the Landowners in order to get a fair and amicable Surface ent that protected the Right Holder as well as the Landowner since 2016, these are attended by numerous landowners and was signed of by some. However we take oint in your letter above and will remove this from the Final Scoping report.
2.2.2	Listed Activities Table
2.2.2.1	Table 1 on pages 16 and 17 of the Draft Scoping Report outlines the listed activities which the Applicant will trigger as a consequence of its intended mining activities. This table is incredibly misleading, as the "aerial extent of the activity" in hectares is only in respect of 6 "minor areas" (12ha) that the Applicant intends mining simultaneously at a point in time. The table must show the full extent of the mining footprint, including all "minor areas" over the life of the mine. This approach by the Applicant is simply unacceptable and creates an impression that the Applicants mining activities will have a minimal footprint where in fact the MR Application area is over 20 000ha.
2.3 C	hange in Land Use
2.3.1	The Applicant's Scoping Report states on page 25, regarding the application of the Spatial Planning and Land Use Management Act, 16 of 2013, that "[a] town and regional planner has been appointed to investigate the relevance of this act to the proposed application".
2.3.2	We wish to record that the Constitutional Court, in the cases of <i>Maccsand</i> (<i>Proprietary</i>) <i>Limited v City of Cape Town and Others CCT 103/11</i> and <i>Swartland Municipality v Louw NO & Others CCT 102/11</i> (which were heard together), found that the holder of, <i>inter alia</i> , a Mining Right is obliged to comply with the relevant zoning requirements and may therefore, only commence Mining Operations, as defined in the MPRD Act, if the zoning of the land allows it.
2.3.3	Accordingly, the Applicant will be required to re-zone the properties on which it intends conducting its proposed Mining Operations. It is recorded that such re-



agricultu	zoning will interfere with our Clients' existing lawful use of their properties as their properties are currently zoned for agricultural purposes. note of the above. The mining activities are temporary, and the land will revert back to re post mining. The applicant will however consult with the local municipality (the ent authority in this regard) in order to find an amicable solution for 2.3 above.
2.4	Impact on landowners' activities
2.4.1	It is submitted that the Applicant's proposed Mining Operations will negatively affect our Clients' agricultural activities. Furthermore, the granting of a Mining Right will impact on the value of our Clients' properties.
2.4.2	The Draft Scoping Report prepared by Greenmined on behalf of the Applicant is incredibly vague, as the Scoping Report does not indicate when and to what extent our Clients' properties will be affected by the Applicant's proposed Mining Operations. This places our Clients in an untenable position as they are unable to ascertain when or how their properties will be affected by the Applicant's invasive mining activities.
2.4.3	The "minor areas" which the Applicant intends mining will be sterilised for an unknown period of time, potentially preventing our Clients from utilising these areas for agricultural purposes. There appears to be a commitment from the Applicant to rehabilitate each area back to its original state. This commitment is however unsatisfactory as our Clients are required to maintain strict environmental practices to satisfy its local and international customers. Returning the land to the required end land use may take many years.
2.4.4	What is most concerning is that on page 3 of the Draft Scoping Report it is stated inter alia that "[I]n the long term, rehabilitation will comprise the reinstatement of all remaining disturbed areas (mining related) prior to the submission of a closure application to the Department of Mineral Resources and Energy (DMRE)."
2.4.5	It appears that final rehabilitation of "minor areas" will only occur in the "long term" and prior to the submission of a closure application to the DMRE. The Applicant is



	applying for a Mining Right for a period of 30 years. It therefore appears that the land will only be returned to its original land use potential after a 30-year period, effectively sterilising our Clients land for this period of time. The Draft Scoping Report attempts to spin this sterilisation as a "positive impact" (page 69 of the Draft Scoping Report) by referring to the fact that landowners will receive some form of alternative income from the Applicant. The Draft Scoping Report provides no detail regarding what this "income" might be or how the Applicant intends compensating landowners for the sterilisation of land for up to 30 years.
2.4.6	The above also contradicts the following statement made in the executive summary of the Draft Scoping Report –
ha of the 20 207.3968	tal footprint to be disturbed by mining activities at any given time calculates to ±12 ha mining right area, upon which <u>a mined-out minor area has to be rehabilitated</u> a subsequent minor area."
2.4.7	Although the Applicant appears to commit to rehabilitating a "minor area" before opening a new "minor area", this is simply untrue considering that rehabilitation will only be completed in the "long term" before a closure application is submitted in 30 years' time.
2.4.8	As will be addressed in detail below, no prospecting activities were ever undertaken on our Clients' properties. The Applicant has no definitive information relating to the presence of gold or alluvial diamonds on our Clients' properties. The Applicant is simply proceeding with a "fishing" expedition, where these so-called "minor areas" will be invasively mined without any knowledge of whether a mineral even exists or can be viably mined. Such a fishing expedition does not in any manner warrant the long-term sterilisation of our Clients' land.
2.4.9	Furthermore, we refer to the Constitutional Court judgment of <i>Bengwenyama Minerals (Pty) Ltd and Others v Genorah Resources (Pty) Ltd and Others 2011 (4) SA 113 (CC)</i> , where the Constitutional Court provided the test for landowner consultation in the context of the MPRD Act. The following is stated in paragraph 67 of the judgment –
	ess required by section 16(4)(b) of the Act thus requires that the applicant must: (a) n writing that his application for prospecting rights on the owner's land has been



detail of what the pro impact the prospection view to reach an agree prospecting operation	eration by the Regional Manager concerned; (b) inform the landowner in sufficient ospecting operation will entail on the land, in order for the landowner to assess what ng will have on the landowner's use of the land; (c) consult with the landowner with a reement to the satisfaction of both parties in regard to the impact of the proposed on; and (d) submit the result of the consultation process to the Regional Manager reiving notification to consult."
2.4.10	The consultation test outlined in <i>Bengwenyama</i> similarly applies to Mining Right applications in terms of the MPRD Act.
2.4.11	The Applicant has failed to inform our Clients "in sufficient detail" of its intended mining activities, in order for our Clients to assess what the impact of mining will have on their use of the land. With the exception of providing the Draft Scoping Report to our Clients on 13 July 2023, no effort has been made to engage with our Clients since the submission of the EA Application and MR Application. Considering how vague Draft Scoping Report is, the Applicant has clearly failed to meet the minimum consultation requirements imposed by the Constitutional Court in Bengwenyama.
2.4.12	The Draft Scoping Report states on page 26 that a water use license application will be submitted in terms of the National Water Act, 36 of 1998, as amended. No mention is made of when this application will be submitted or what listed water uses will be applied for. It is submitted that the Applicant cannot at this stage even identify the water uses it will trigger as it has failed to identify or specify where mining will be undertaken. This is particularly concerning as the increased use of water is rated as a "high significance" impact on page 71 of the Draft Scoping Report and this impact can only be partially mitigated. It is reiterated that our Clients utilise the land for agricultural purposes where reliance on water resources is critical.
Response to	comment 2.2.2 as well as 2.4
authorisatior thirty-six pro though the p	roughout the DSR Invest in Property 99 (Pty) Ltd applied for environmental not o mine alluvial diamonds and gold from a 20 207.3968 ha area that extends over perties in the Lejweleputswa magisterial district of the Free State Province. Even project application extends over a vast area, the Applicant proposes to divide the footprint (hereinafter referred to as the "major area") into smaller mining areas of ±2



ha each (hereinafter referred to as the "minor areas") that will be positioned in between areas of agricultural importance. In other words, the total footprint to be disturbed by mining activities at any given time calculates to ±12 ha of the 20 207.3968 ha mining right area, upon which a mined-out minor area has to be rehabilitated prior to the opening of a subsequent minor area. This rehabilitation will also be done with consent from the landowner, prior to the reopening of the next area. The current project proposal will entail the disturbance of ±0.06% of the mining right area (major area) at any given time, as concurrent rehabilitation (strip-mining) is proposed.

- Operational phase that is presently expected to entail the simultaneous mining of six (6) minor areas within the footprint of the major mining right area. The estimated footprint of a single minor area is proposed to be ±2 ha, meaning that the footprint of the operational areas will calculate to a maximum of ±12 ha at any given time (should all six minor areas be operational). The mining method to be implemented at each minor area will resemble the current prospecting invasive activities. Upon the prospecting and exploration of allowable (agreed to by the landowner) farm portions, the opencast and strip-mining method will be used to recover diamond bearing gravel that will be processed, upon which the concentrated product is transported to an off-site recovery plant.
- Decommissioning phase which will include activities that can be divided into medium- and long term categories. In the medium term, rehabilitation will entail the continuous reinstatement of mined-out minor areas through the use of overburden and spoil material to backfill excavation pits, reinstatement of decommissioned processing areas, rehabilitation of settling ponds as well restoring eroded areas and the management of weeds and invasive plant species. In the long term, rehabilitation will comprise the reinstatement of all remaining disturbed areas (mining related) prior to the submission of a closure application to the Department of Mineral Resources and Energy (DMRE). Long term rehabilitation will entail reinstatement of all remaining disturbed areas if any (mining related) that might be left that is required to be done in order for DMRE to give closure on the proposed mining right area. All the minor areas will indeed be rehabilitated as proposed above prior to opening new areas. This will also be stated clearly in the FSR.
- It is important to reiterate that the applicant confirmed that no mining will take place in pivots and orchards unless the run is so rich the landowner has the final say should a run migrate and move in the direction of restricted areas. The areas to be mined are dormant tracts of land that is not cultivated, mainly due to the fact that they do not have sufficient agricultural water use rights to turn some of this land into agricultural use. Due to the topography and ancient paleo channels certain land is so barren and rocky due to old river deposits that cannot be used for profitable farming.



 Should the MR be granted mining will commence on farms where prospected already took place and on the other farms in question a drilling and trenching program will comment after an agreement has been reached between the Right Holder and the Landowner to ascertain further viable and possible mining sites. A water use license application will be submitted in terms of the National Water Act, 36 of 1998, as amended. Water uses applicable to the mining activities will be applied for once the mining areas in consultation with the landowners has been finalised. As it is agreed by the applicant that active agricultural areas and existing cultivated land will be regarded as no go zones unless otherwise agreed to water uses will only then be determined. This will further be responded to in the Draft Environmental Impact Assessment Report, which will also be provided to the specialists forming part of the project team for their input.
2.5 Failure to assess cumulative impacts
2.5.1 In the executive summary of the Draft Scoping Report, it is stated that — "Invest in Property 99 (Pty) Ltd applied for environmental authorisation to mine alluvial diamonds and gold from a 20 207.3968 ha area that extends over thirty-six properties in the Lejweleputswa magisterial district of the Free State Province. Even though the project application extends over a vast area, the Applicant proposes to divide the mining right footprint (hereinafter referred to as the "major area") into smaller mining areas of ±2 ha each (hereinafter referred to as the "minor areas") that will be positioned in between areas of agricultural importance. In other words, the total footprint to be disturbed by mining activities at any given time calculates to ±12 ha of the 20 207.3968 ha mining right area, upon which a mined-out minor area has to be rehabilitated prior to the opening of a subsequent minor area."
2.5.2 Considering this statement, it is impossible to assess the cumulative impacts of the Applicant's proposed Mining Operations, as the Draft Scoping Report does not even mention how many of the so-called "minor areas" will be mined during the life of the Applicant's proposed mine.



2.5.3	Appendix 4 to the Draft Scoping Report is a "site layout plan". The Applicant intends to construct, in each "minor area", stockpiles, a salvage yard, a settling pond, parking bays, a kitchen and processing equipment (amongst other infrastructure). Without identifying where these "minor areas" will be located and in fact how many "minor areas" will be mined, it is impossible to assess the impacts (including the cumulative impacts) of this infrastructure on our Clients' land and use thereof.
2.5.4	Item 1(d) of Appendix 2 to the EIA Regulations sets out the minimum requirements applicable to a Scoping Report. Item 1(d) of Appendix 2 states that the objective of the Scoping report is to, <i>inter alia</i> –
identification of impac ranking process of all	the preferred site, through <u>a detailed site selection process</u> , which includes an its and risks inclusive of <u>identification of cumulative impacts</u> [our emphasis] and a the identified alternatives focusing on the geographical, physical, biological social, all aspects of the environment.
2.5.5	We submit that the Draft Scoping Report –
2.5.5.1	does not, through a detailed site selection process, identify or confirm any preferred sites; and
2.5.5.2	makes no mention of the potential cumulative impacts associated with the Applicant's proposed Mining Operations, which we submit cannot be assessed in circumstances where preferred sites have not been identified.
2.5.6	It is evident from the above that the Draft Scoping Report submitted by the Applicant does not meet the minimum requirements set out in Appendix 2 to the EIA Regulations and therefore cannot be accepted by the DMRE.
done in consu areas and exis These comme	pertaining to site layout, cumulative impacts as well as any alternatives can only be ultation with the landowners as it is agreed by the applicant that active agricultural sting cultivated land will be regarded as no go zones unless otherwise agreed to. ents will be responded to in the Draft Environmental Impact Assessment Report, to be provided to the specialists forming part of the project team for their input. All



comments, concerns and/or objections received as part of this process will be listed and submitted to DMRE for consideration.
A non-invasive visit to the farms in question with a geologist along with the applicant and the landowners is proposed in order to identify areas of potential.
 2.6 Prospecting Operations 2.6.1 On page 17 of the Draft Scoping Report, under the heading "[D]escription of the activities to be undertaken", it is stated that –
"[t]he Applicant, Invest in Property 99 (Pty) Ltd, currently holds a prospecting right (FS 30/5/1/1/2/474 PR) over the proposed mining right application area, where the prospecting for alluvial diamonds is in progress. Owing to the prospecting outcome [our emphasis] up until now, the Applicant applied for a mining right for the winning of alluvial diamonds and gold."
2.6.2 The Draft Scoping Report further states on page 27, under the heading "[N]eed and desirability of the proposed activities", that –
"[t]he prospecting results (to date) have shown that the <u>prospecting area has a high potential to yield diamondiferous gravel</u> . Prospecting has however also shown that the <u>presence of diamondiferous gravel is highly variable and cannot be projected based on the amount of prospecting done to date</u> . The Applicant therefore desires the proposed mining right to incorporate the entire prospecting right area as this will allow additional time for <u>prospecting</u> and mining of the resource within the remaining footprint."



2.6.3	The Draft Scoping Report goes further on page 22 to state that –
adding to the of these techn	ty of alluvial diamond deposits in turn <u>necessitate prospecting to precede mining activities</u> , timeframe required to successfully exploit the resource present within the study area. In light nicalities, and the fact that diamondiferous gravel requires constant pursuing, the Applicant roposed project to extend over a 30 year period."
2.6.4	As already stated above, the Applicant has not conducted any prospecting activities on our Clients' properties.
2.6.5	The Applicant's Draft Scoping Report does not in any manner outline what additional prospecting the Applicant intends undertaking. Our Clients cannot therefore assess how these proposed prospecting activities will affect their continued use of their land. We once again refer to the Constitutional Court Judgment in <i>Bengwenyama</i> , referred to in <u>2.4.9</u> above.
2.6.6	It is further recorded that this MR application is grossly opportunistic, as the Applicant is seeking to reserve over 20 000 ha of land for a period of 30 years for prospecting activities. The MPRD Act provides that a Prospecting Right cannot be granted for a period of more than 8 years (including any period of renewal). The Applicant is attempting to circumvent this legislative restriction. This is unreasonable and unlawful.
2.6.7	It is submitted that the Applicant, at best, is restricted to applying for a Mining Right and an EA over properties where –
2.6.7.	1 prospecting results have shown that a mineral is present on the properties;
2.6.7.	2 the target areas have been clearly identified;



1 1	
	2.6.7.3 the mineral can be optimally mined; and
	2.6.7.4 the impacts of mining have been properly assessed or are capable of being assessed and can be mitigated to reasonable levels.
	2.6.8 This clearly excludes our Clients' properties.
	2.6.9 In light of the above, and specifically due to the fact that the Applicant has only conducted limited prospecting activities, we are of the view that both the Applicant's EA Application and the MR Application must be refused as the Applicant will not be able to prove that it can optimally mine the minerals which are subject to its MR Application.
	2.6.10 To reiterate, the negative impacts associated with the Applicant's proposed Mining Operations cannot be justified as the Applicant's operations will amount to an arbitrary "fishing" exercise as it cannot confirm the presence of any diamond deposits on our Clients' properties.
	Comments noted however the applicant does have ample evidence from prospecting done in the area that mining operations will indeed be viable.
	3 Conclusion
	3.1 It is evident from the comments and objections outlined in paragraph 2_above that the EA Application is significantly flawed as a result of several non-compliances with the EIA Regulations.
	3.2 Accordingly, we submit that the Applicant's EA Application is a "non-starter" and the DMRE is obliged to reject the Draft Scoping Report.
	3.3 In terms of regulation 44 of the EIA Regulations, these comments and objections must be recorded in the reports and plans to be submitted to the competent authority pursuant to the EA Application.



			3.4		ice more than 60% of the potato seeds in South Africa s). Any mining or related activities on our Clients' ton South Africa's food security.
			3.5	All of our Clients' rights are reserve	ed.
				eived for you as well as our respons MRE for their consideration.	se will be incorporated in the Final Scoping Report to
Lawful occupier/s of the land		None of the land	lowners identify ad	lditional lawful occupiers to be conta	acted.
Landowners or lawful on adjacent properties	х	-		-	-
Haib Systems Trading 04 Trading (Pty) Ltd		No comments re	eceived to date to b	be added to the final scoping report.	
Portion 0 (Remaining Extent) of Catharina 44 Portion 8 of Catharina 44	х				
Submac Plant CC Portion 0 of Onrust 332	x	No comments re	eceived to date to b	pe added to the final scoping report.	
L	l	l			



Mr. PJ Roos Portion 2 (Remaining Extent) of Uitkyk 342	x	No comments received to date to be added to the final scoping report.
Abwena Boerdery (Pty) Ltd Portion 4 (Remaining Extent) of Cawoods Hope 324	х	No comments received to date to be added to the final scoping report.
Callender-Easby Trust Portion 0 (Remaining Extent) of Vryheid 663 Portion 2 of Vryheid 663	Х	No comments received to date to be added to the final scoping report.
Laucob Boerdery CC Portion 3 of Vryheid 663	Х	Comments received from Malan Scholes Attorneys.
Leeuwheuvel Boerdery (Pty) Ltd Portion 1 of Vryheid 663 Portion 1 (Remaining Extent) of Overschot 496 Portion 4 of Overschot 496	х	No comments received to date to be added to the final scoping report.
Mr. H Esterhuyse Portion 1 of Buitenhoop 333	Х	No comments received to date to be added to the final scoping report.



]
Mr. PJ Esterhuyse Portion 2 of the farm Buitenhoop 333	Х	No comments received to date to be added to the final scoping report.
VTV Bemarking (Pty) Ltd Portion 0 (Remaining Extent) of Buitenhoop 333 Portion 0 of Annex-Naudesfontein 1618 Portion 2 of Naudesfontein 263	х	No comments received to date to be added to the final scoping report.
Tilba Estate (Pty) Ltd Portion 0 (Remaining Extent) of Naudesfontein 263	х	Comments received from Malan Scholes Attorneys.
Callavista (Pty) Ltd Portion 0 of Vaal-laagte 274 Portion 0 of Holpan 260	х	No comments received to date to be added to the final scoping report.
Ivanco Invest (Pty) Ltd Portion 0 of Concordia 933 Portion 0 of Pontrift 404 Portion 0 (Remaining Extent) of Schoolplaats Annex 4	х	Comments received from Malan Scholes Attorneys.



Sanet Nel Trust Portion 3 of Pandam 467	х	No comments received	d to date to be added to the final scoping report.	
Uys Familie Boerdery (Pty) Ltd Portion 0 (Remaining Extent) of Ganna Vlakte 19	X	7 August 2023	I herewith formally lock my objection against the proposed mining of Gold Ore and Diamonds (Alluvial) on the mentioned farms listed below. Mining and farming is directly the opposite of each other and as a concerned farmer who takes care of the land, mining is against everything I stand for. Please put my serious objection on record.	Thank you for taking part in the Public Participation Process of the mining right application applied for by Invest in Property 99 (Pty) Ltd under reference number FS 30/5/1/2/2/10177. You are hereby registered as an Interested and Affected Party and will receive further communication regarding this application. Greenmined Environmental (Pty) Ltd, the independent environmental consultant on the application, thank you for your objections on the Draft Scoping Report and herewith acknowledge receipt of your correspondence dated 7 August 2023. We take note of your concerns and will incorporate your comments into the Final Scoping Report, for consideration by the Department of Mineral Resources and Energy (DMRE).
Municipal councillor Ward 8	Х	No comments received	d to date to be added to the final scoping report.	
Municipality	Х	No comments received	d to date to be added to the final scoping report.	



Tokologo Local Municipality					
Organs of state (Responsible for infrastructure that may be affected Roads Department, Eskom, Telkom, DWA etc	х	-	-	-	
Department of Police, Roads and Transport	Х	No comments re	eceived to date to be added to the final scoping report.		
Eskom	Х	No comments re	eceived to date to be added to the final scoping report.		
Department of Water and Sanitation	Х	No comments re	No comments received to date to be added to the final scoping report.		
Department of Public Works and Infrastructure	х	No comments received to date to be added to the final scoping report.			
Communities		No communities	s border the proposed mining area or were identified wi	ithin 100 m from the site.	
-	-	-	-	-	
-	-	-	-	-	
-	-	-	-	-	
Dept. Land Affairs	х	No comments received to date to be added to the final scoping report.			
-	-	-	-	-	
Traditional Leaders		No tradition lead	ders borders the proposed mining area or were identifie	ed within 100 m from the site.	
-	-	-	-	-	
-	-	-	-	-	



Dept. Environmental Affairs	X			
			<u>-</u>	
Department of Economic Small Business Development, Tourism and Environmental Affairs.	X	No comments received to date to be added to the final scoping report.		
Other Competent Authorities affected		-		
Department of Agriculture and Rural Development – FS	Х	No comments re	received to date to be added to the final scoping report.	
Department of Labour	Х	No comments received to date to be added to the final scoping report.		
Lekwa-Teemane Local Municipality	Х	No comments received to date to be added to the final scoping report.		
Lejweleputswa District Municipality	X	No comments received to date to be added to the final scoping report.		
South African Heritage Resources Agency (SAHRA)	Х	No comments received to date to be added to the final scoping report.		
OTHER AFFECTED PARTIES	•	-		
-		-	-	
INTERESTED PARTIES		-	-	

iv) The Environmental attributes associated with the sites

(1) Baseline Environment

(a) Type of environment affected by the proposed activity.

(its current geographical, physical, biological, socio-economic, and cultural character)

This section describes the general biophysical, cultural and socio-economic environment as well as baseline conditions that may be affected by the proposed mining project. The information provided here was obtained from desktop studies and must be treated as preliminary. More detailed information based on site specific conditions, obtained during site assessments and focussed investigations will be collected during the EIA process and elaborated on in the DEAIR.

PHYSICAL ENVIRONMENT

CLIMATE

Boshof normally receives about 301 mm of rain per year, with most rainfall occurring mainly during summer. The chart below (lower left) shows the average rainfall values for Boshof per month. It receives the lowest rainfall (0 mm) in July and the highest (54 mm) in March. The monthly distribution of average daily maximum temperatures (centre chart below) shows that the average midday temperatures for Boshof range from 17.4°C in June to 31°C in January. The region is the coldest during July when the mercury drops to 0°C on average during the night. Consult the chart below (lower right) for an indication of the monthly variation of average minimum daily temperatures. Information obtained from SA Explorer.

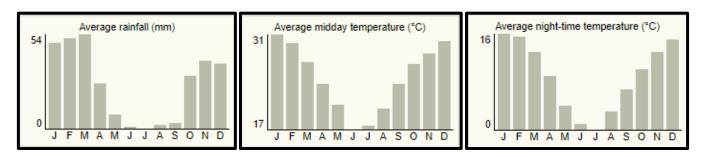


Figure 2: Charts showing the climatic averages of the Piketberg area (image obtained from SAExplorer).

TOPOGRAPHY

The topography of the study area is known to be flat supporting riparian thickets, accompanied by seasonally flooded grasslands and disturbed herblands often dominated by alien plants without distinct topographic features. The majority of the study area lies at an elevation of >1200 m above mean sea-level (mamsl), except along the lower reaches of the Vaal River, where the elevation declines to ±1197 mamsl. Elevation gradually increases in a south-easterly direction as one moves away from the riverbed.



GEOLOGY AND SOILS

The geology of the Boshof area belongs to the Kalahari Group, with aolin sand. The diamond fields of the study area are broadly underlain by Ventersdorp lavas or Dwyka and Ecca Group shales and conglomerates. Two types of gravels have been identified in the study area, namely the Rooikoppie gravels and the Terraced alluvial gravel within the valleys which may be calcretised.

Both the palaeo and modern rivers within the study area were formed on a floor of eroded Ventersdorp lavas of the Allanridge Andesite Formation and all flow southwards due to Late Pliocene uplift of the Griqualand-Transvaal Axis into the Vaal system.

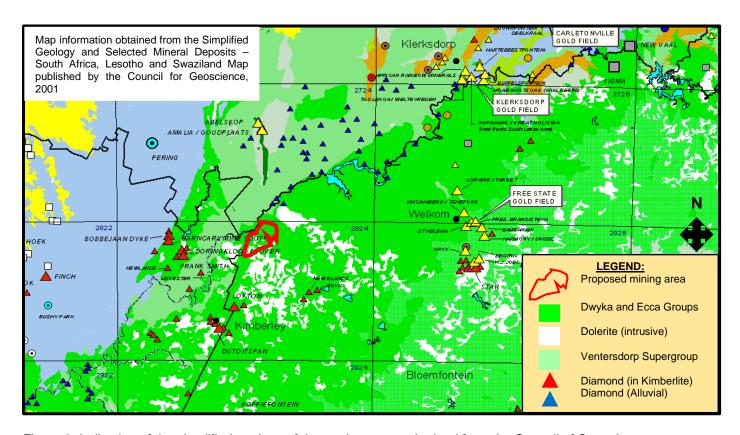


Figure 3: Indication of the simplified geology of the study area as obtained from the Council of Geoscience.



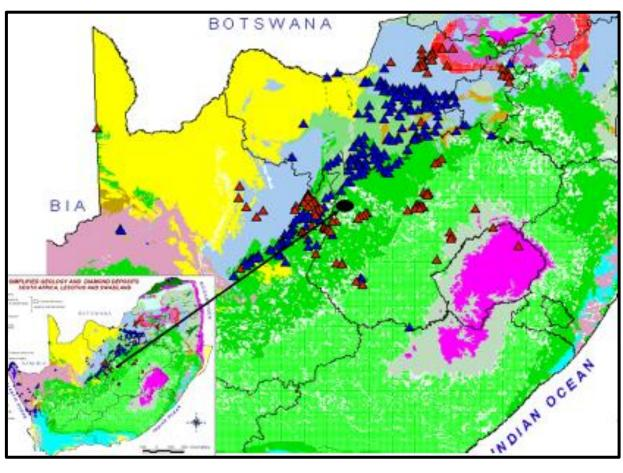


Figure 4: Map showing the alluvial diamond (blue triangle) and diamond in kimberlite (red triangle) resources within the study area.

HYDROLOGY

(Information extracted from: 1. Internal Strategic Perspective: Lower Vaal Water Management Area (WMA No. 10), Department of Water Affairs and Forestry, 2004. 2. Classification of Significant Water Resources (River Wetlands, Groundwater and Lakes) in the Upper, Middle and Lower Vaal Water Management Areas (WMA) 8, 9, 10: Management Classes of the Vaal River Catchment Report, Department of Water Affairs, 2012)

The proposed mining area stretches inland from the east, south-eastern bank of the Vaal River (Free State Province), and is located within the Lower Vaal Water Management Area (WMA No. 10) and the Vaal Downstream/Bloemhof Sub Water Management Area.

The water use in WMA No. 10 is dominated by irrigation, which represents 80% of the local requirements for water. According to the *Internal Strategic Perspective for the Lower Vaal Management Area* (IPS: Lower Vaal WMA) as compiled by the Department of Water and Sanitation (then Department of Water Affairs and Forestry) in 2004, ±12% of the requirements is for urban and industrial use, 7% for rural domestic supplies and stock watering, and the remainder for mining purposes.

The water quality within the WMA varies from poor in the highly developed areas to good in the less developed areas. The water quality is impacted on by point discharges from



industries, wastewater treatment works, mine dewatering, irrigation return flows and diffuse sources such as runoff from mining and industrial complexes, agriculture and urban areas (IPS: Lower Vaal WMA 2004).

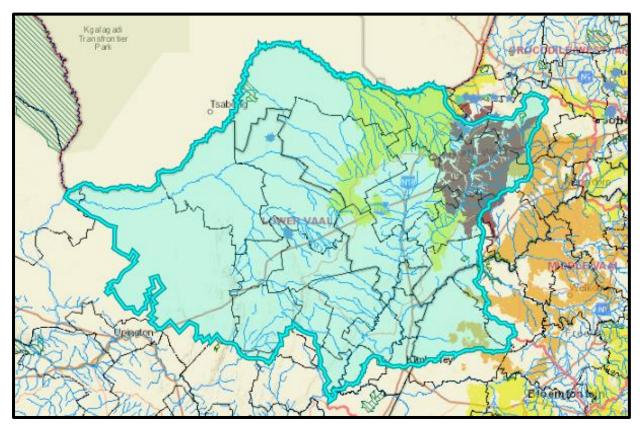


Figure 5: Map showing the location of the Lower Vaal Water Management Area (WMA No. 10) (blue polygon) (Image obtained from BGIS Map Viewer – National Wetlands and NFEPA).

The Vaal River downstream of Bloemhof Dam serves as a conveyance conduit to supply water for irrigation and urban use in the lower reaches of the Vaal River (Kimberley, Christiana, Warrenton, Windsorton, Barkly West and Delportshoop). Outside the riparian zone, dryland commercial agriculture is the prominent land-use in the subWMA.



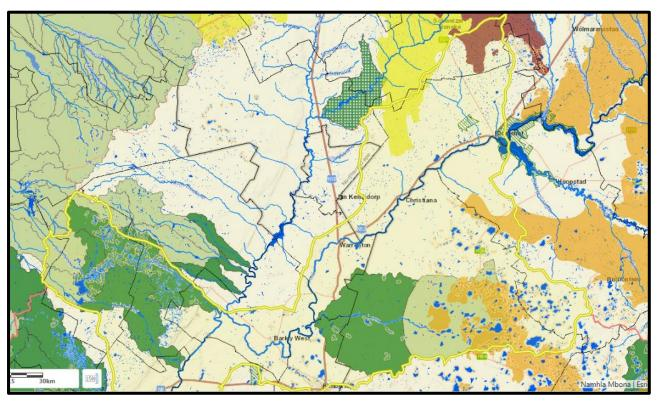


Figure 6: Map showing the location of the Vaal Downstream/Bloemhof Sub Water Management Area (WMA No. 10) (yellow polygon) (Image obtained from BGIS Map Viewer – National Wetlands and NFEPA).

AIR QUALITY AND NOISE AMBIANCE

The air and noise ambiance of the study area was historically representative of an agricultural environment in which farming equipment operates with occasional dust emissions from denuded areas. The agricultural use of the study area intensified over years, and current land uses include crop production supported by centre-pivot irrigation, orchards, dryland farming, game and livestock farming, diamond mining, and tourism, all of which contribute to the atmospheric quality and noise ambiance of the study area. A surfaced public road, turning from the R708, cross the proposed mining area, and will be used as main access road. This road follows the Vaal River in a south-western direction.

BIOLOGICAL ENVIRONMENT

GROUNDCOVER

The proposed site falls within the Savanna Biome. It was established that the following vegetation types, as classified by Mucina and Rutherford (2006), are present, alternatively may be present within the study area:

- Kimberley Thornveld (SVk 4);
- Schmidtsdrif Thornveld (SVk 6);



Highveld Alluvial Vegetation (AZa5).

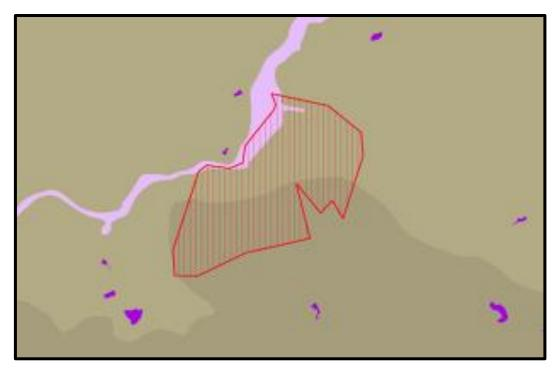


Figure 7: Vegetation types over which the proposed mining area extends. Where the light purple indicates Highveld Alluvial Vegetation (AZa5); light brown shows Kimberley Thornveld (SVk4), and dark brown shows the extent of Schmidtsdrift Thornveld (SVk6) (Image obtained from BGIS Map Viewer – National Wetlands and NFEPA).

Kimberley Thornveld (SVk4):

Kimberly Thornveld (SVk 4) is characterised by plains, often slightly irregular, with a well-developed tree layer of *Acacia erioloba*, *A. tortilis*, *A. karroo* and *Boscia albitrunca*. The vegetation type has a well-developed shrub layer with occasional dense stands of *Tarchonanthus camphoratus* and *A. mellifera*. The area usually has numerous denuded areas with an open grass layer.

The vegetation type is classified as Least Threatened although only 2% of it has been included in formally protected areas such as the Vaalbos National Park, Sandveld Nature Reserve, Bloemhof Dam Nature Reserve and S.A. Lombard Nature Reserve. 18% of the natural occurring vegetation has been transformed and a conservation target of 16% was set for the vegetation type (Mucina and Rutherford 2006).

Schmidtsdrif Thornveld (SVk6):

Schmidtsdrif Thornveld (SVk 6) is mostly a closed shrubbly thornveld dominated by *Acacia mellifera* and *A. tortilis*. Apart from grasses, bulbous and annual herbaceous plant species are prominent. The vegetation is sometimes very disturbed due to overgrazing by goats and others browsers.



The vegetation type is classified as Least Threatened although only 0.2% of it is formally protected within the Vaalbos National Park. 13% of the natural occurring vegetation has been transformed and a conservation target of 16% was set for the vegetation type. The alien invader plant species know as Mesquite or *Prosopis* has become a nuisance in the Schmidtsdrif Thornveld and requires continues monitoring and management. (Mucina and Rutherford 2006).

Highveld Alluvial Vegetation (AZa5):

The Highveld Alluvial Vegetation (AZa5) vegetation type within the study area is mainly found along the banks of the Vaal River, and is known for its flat topography that supports riparian thickets mostly dominated by *Acacia karroo*, accompanied by seasonally flooded grasslands and disturbed herblands often dominated by alien plants. Important species within this vegetation type include, but is not limited to, *Acacia karroo*, *Salix mucronata* subsp. *mucronata*, *S. mucronata* subsp. *woodii*, *Ziziphus mucronata*, *Celtis africana*, *Rhus lancea*. Herbs: *Persicaria lapathifolia*, *Alternanthera sessilis*, *Barleria macrostegia*, *Corchorus asplenifolius*, *Equisetum ramosissimum*. Graminoids: *Agrostis lachnantha*, *Andropogon eucomus*, *Chloris virgata*, *Cynodon dactylon*, *Eragrostis plana*.

The vegetation type is classified as Least Threatened with nearly 10% of it formally protected in various Nature Reserves. This vegetation type is prone to invasion by a number of weeds, encouraged by the high nutrient status of soils and ample water supply.

BIODIVERSITY CONSERVATION AREAS

The Free State Biodiversity Plan shows that Ecological Support Areas (ESA) were identified within the study area. The Lexicon of Biodiversity Planning in South Africa defines an ESA as "an area that must be maintained in at least fair ecological condition (semi-natural/moderately modified state) in order to support the ecological functioning of a CBA (critical biodiversity area) or protected area, or to generate or deliver ecosystem services, or to meet remaining biodiversity targets for ecosystem types or species when it is not possible or no necessary to meet them in natural or near-natural areas".



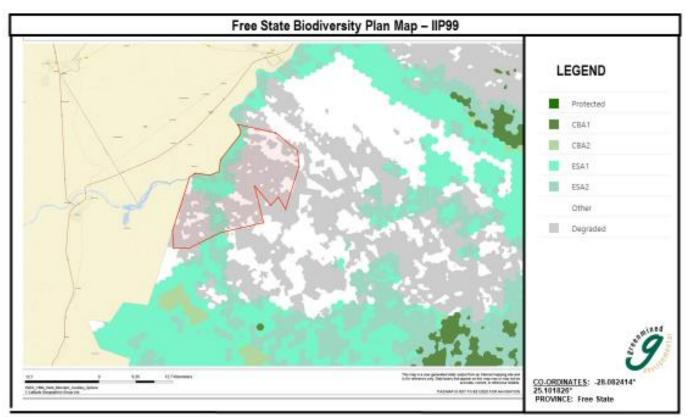


Figure 8: Free State Biodiversity Plan showing the proposed mining area that extends over an ESA1 area.

MINING AND BIODIVERSITY

(Information extracted from the Mining and Biodiversity Guideline: Mainstreaming Biodiversity into the Mining Sector, Department of Environmental Affairs, Department of Mineral Resources, Chamber of Mines, 2013)

The Mining and Biodiversity Guideline, compiled by the South African Mining and Biodiversity Forum (SAMBF) provides the mining sector with a practical, user-friendly manual for integrating biodiversity considerations into planning processes and managing biodiversity during the developmental and operational phases of a mine, from exploration through to closure.

When the proposed mining footprint is layered over the Mining and Biodiversity Map, as shown in the figure below, the study area falls outside any identified biodiversity sensitive area and therefore does not require any additional action.



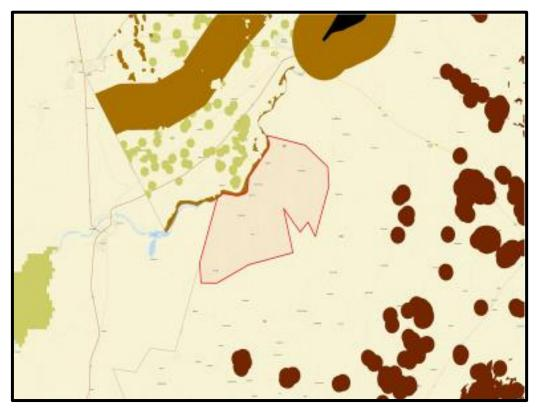


Figure 9: The Mining and Biodiversity importance map with the proposed mining footprint indicated by the red polygon.

Black – Legally protected, mining prohibited; Dark Brown – Highest biodiversity importance, highest risk for mining;

Lighter Brown – High biodiversity importance, high risk to mining; Dull Yellow – Moderate biodiversity importance.

FAUNA

Fauna that may be present on, or visit the study area, includes reptiles such as tortoises, harlequin snakes, sand snakes, skaapstekers, house and mole snakes, puff adders and even cape cobras. The area is also home to numerous bird species nesting in the riparian vegetation along the Vaal River, as well as the shrub and tree cover inland from the river valley.

Various game farms were established within the area, where amongst other species springbok, kudu, oryx, zebra, waterbuck, ostrich and black wildebeest roam. Duiker and steenbok also frequent the area. Predators such as the African wild cat, aardwolf, black-backed jackal, caracal, and genet are also present within certain natural areas.

HUMAN ENVIRONMENT

CULTURAL AND HERITAGE ENVIRONMENT

The study area is rich in history that extends from the Stone Age to the very recent (1997) diamond rush upon rediscovery of diamonds along the banks of the Vaal River on the Free State side. Stone Age activity is supported by rock art and the presence of stone



implements (e.g. Stowlands). The discovery of diamonds in the Vaal River in the 1870's catechized the eventual founding of the town of Christiana on the Northern Cape Province side of the Vaal River (nearest town to the application area). The area is also rich in Anglo-Boer War history, such as Christiana town being the first ZAR (Zuid-Afrikaanse Republic) town to be captured by General Hunter on 16 May 1900.

The South African Heritage Resources Agency (SAHRA) compiled the Palaeontological (fossil) Sensitivity Map (PSM) to guide developers, heritage officers and practitioners in screening palaeontologically sensitive areas at the onset of a project. When the footprint of the proposed mining area is placed on the PSM, it shows the study area to extend over areas of high (orange), moderate (green), low (blue), insignificant/zero (grey), and unknown (white) concern as presented in the figure below. In light of this, a palaeontological desktop study will be conducted that will comment on the need for a field based assessment.

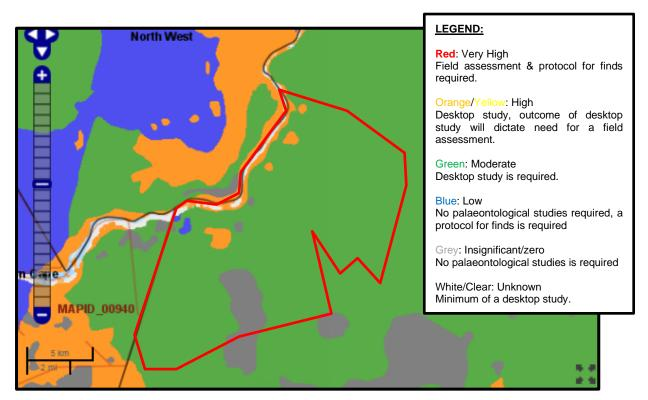


Figure 10: The SAHRA palaeontological sensitivity map shows that the proposed mining footprint (red polygon) extends over areas of High, Moderate, Low, Insignificant/Zero, or Unknown concern.



SOCIO-ECONOMIC ENVIRONMENT

(Information extracted from the Social and Labour Plan for the Invest in Property 99 (Pty) Ltd Mining Operation, Lejweleputswa Magisterial District, 2019)

The proposed mining area is located on the south-eastern bank of the Vaal River within the Free State Province and forms part of Ward 8 of the Tokologo Local Municipality. The Tokologo local municipality is a category B municipality located within the Lejweleputswa district in the Western Free State Province. Boshof is the capital town and is situated in the centre, whilst Dealesville is further east of Boshof, and Hertzogville is situated in the north of the municipal area. Dealesville is the smallest town within Tokologo Local Municipality.

Population Dynamics

According to STATS (2011), the Tokologo Local Municipality consists of a total of 28 926 people, of which 84.5% is African black, 9.9% is white, with the other population groups making up the remaining 5.6%.

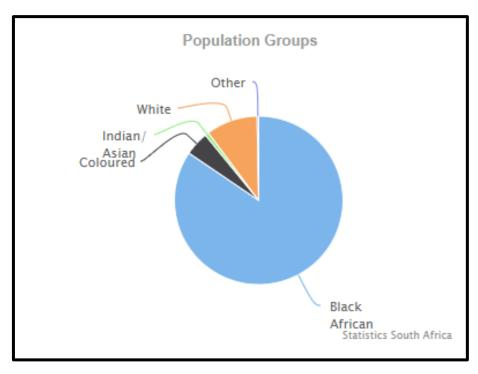


Figure 11: Indication of the population groups of the Tokologo municipal area.

Tokologo population had more males than females from the age of 35-64 with percentage contribution of 1.2%. Even though the male population has been more than the female population since 1996, there was a slight decrease of 0.7% between 2001 and 2011. In terms of gender, the table below shows a slight increase of 1.5% of males compared to 1996, 2001 and 2011 where female was dominating in Tokologo local municipality.



Table 6: Sex ratio (male per 100 female – 102).

Age group	Gen	Total	
	Male	Female	
0-14 (Children)	4262	4042	8303
15-34(Youth)	5024	5055	10079
35-64(Adults)	4328	3997	8325
65+(Elderly)	1120	1322	2442
Total	14733	14416	29149

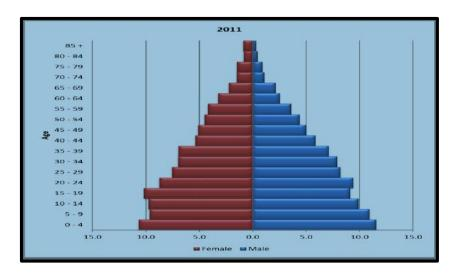


Figure 12: Gender profile of the Tokologo municipal area.

Economic Profile

The primary activities in Boshof are restricted to agriculture which includes livestock farming, game farming and crop farming. The commercial sector mainly consists of service provision to the agricultural community in the rural hinterland. The trade and service sector in Hertzogville is focused on providing for the basic needs of the local urban and surrounding farming community only. The industrial sector in Hertzogville consists of the co-operative where agricultural products are processed, the abattoir and a few light industrial activities relating to vehicle maintenance and the agricultural sector. Dealesville is a service centre to its local residents, providing only the most essential services. Livestock farming and crop farming activities are most common in the area, although salt works on a small scale also exist at some of the numerous salt pans characterizing the area.

The sectorial composition to the different sectors for the GDP contribution is as follows:

Agriculture	24.6%
Mining	21.6%
Manufacture	2.9%
Electricity	2.9%



Construction	2.5%
Trade	12.3%
Transport	5.0%
Finance	7.6%
Community services	20.7%

Education Levels

The figure below shows percentage distribution of Tokologo population aged 5-24 years who were attending school during the population census 2011. In 2011, 66.5% were found to be attending school whereas 33.5% were not. Males were found to be attending school more than females with 67.7% and 65.3% respectively.

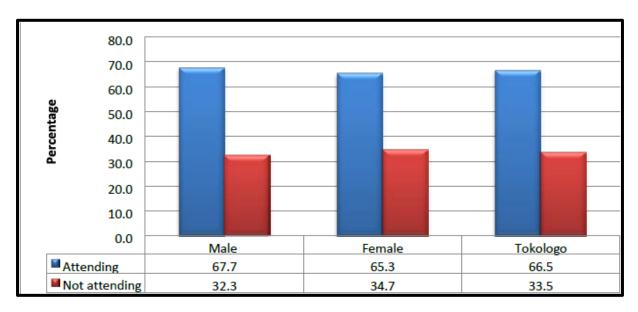


Figure 13: School attendance based on gender distribution.

The figure below shows the education levels of population aged 5 years and above in Tokologo at 12.6% in 2011. As for higher education levels, there was a decrease in number of people who attained higher education level certificates from 1996 to 2001 from 2.2% to 1.8%, however, there was an increase from 1.8% to 3.4% in 2001 and 2011 respective.



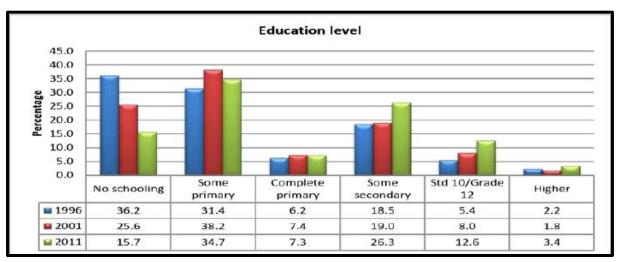


Figure 14: Education levels of the Tokologo population.

The figure below show an increase of people who has obtained Grade 12 as compared to 2011. There was also a slight increase in people who obtained higher/national diploma with grade 12/occupational certificate/ NQF 6. One of the concerns in the municipality is an increase of people who doesn't attend school and end-up increasing the number of unemployed people in the municipality.

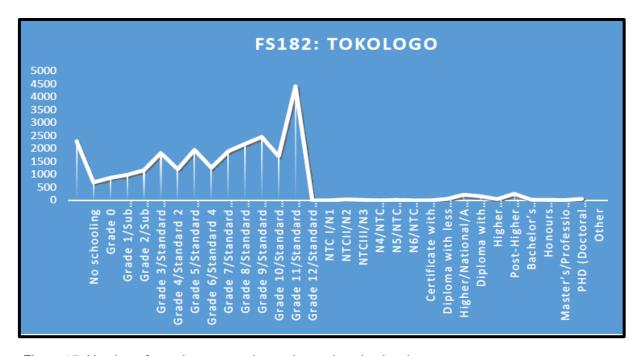


Figure 15: Number of people compared to various education levels.

Employment Profile

The indicators show that the overall unemployment rate for Tokologo increased steadily from 22.8% in 1996 to 27.4% in 2011 whereas in 2001 it was 16.9%. Female unemployment rate over the years 1996, 2001 and 2011, is greater than that of males. It



is clear that the labour participation rate was the highest in 2001 with 59.5% followed by 1996 with 58.6% then 2011 with 50.0%. Same pattern is shown for both male and female youth participation rate. Labour absorption rate was found to the highest in 1996 with 45.2% and decreased to 36.3% in 2011 whereas for both male and female it was also highest in 1996 with 61.3% and 29.6% respectively.

Income Profile

The people that are employed earn an average wage. 1.2% of the household income is between R1.00 and R4 800.00 per month. 5.1% of the household income is between R4 801.00 and R9 600.00 per month. 43.9% of the household income is between R9 601.00 and R19 600.00 per month. 25.6% of the household income is between R19 601.00 and R38 200.00 per month. 8.4% of the household income is between R38 201.00 and R76 400.00 per month. 4.7% of the household income is between R76 401.00 and R153 800.00 per month. 4.7% of the household income is between R153 801.00 and R307 600.00, 3.2% of the household income is between R307 601.00 and R614 400.00, 1.1% of the household income is between R614 001.00 and R1 228 800.00, 0.3% of the household income is between R1 228 801.00 and R2 457 600.00 and lastly 0.1% of the household income is R2 457 601.00 +. Please refer to the figure below.

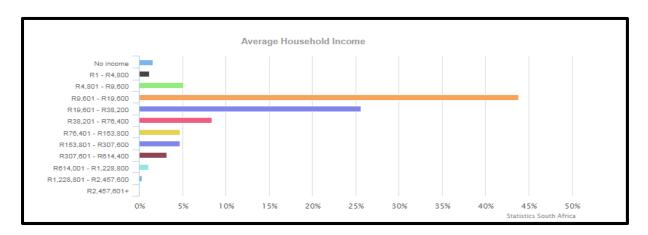


Figure 16: Average household income.

Unemployment

9 122 people are economically active (employed or unemployed but looking for work), and of these 27.4% are unemployed. Of the 4 647 economically active youth (15 – 34 years) in the area, 35.8% are unemployed. Tokologo Local municipality is the lowest recorded unemployment rate in the district, it has increased from 20.3% in 2005 to 26.8% percent in 2014, with the average of 23% unemployment rate.



The below figure shows labour absorption rates in Tokologo local municipality over census years 1996, 2001 and 2011. Labour absorption rate was found to the highest in 1996 with 45.2% and decreased to 36.3% in 2011 whereas for both male and female it was also highest in 1996 with 61.3% and 29.6% respectively.

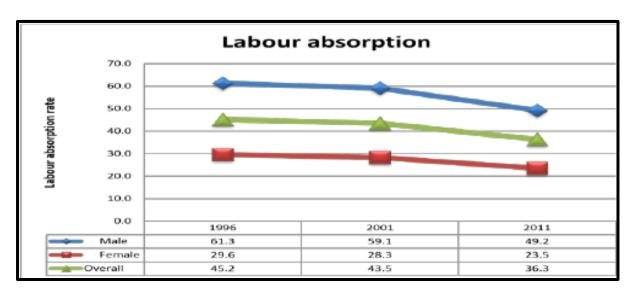


Figure 17: Labour absorption figures.

The figure below shows youth (15-35 years) unemployment rate of Tokologo local municipality by gender. Over the years 1996, 2001 and 2011, the unemployment rate was found to be 27.1%, 32.4% and 35.2% respectively and again the female unemployment rate lead over males and Tokologo municipality since 1996 to 2011.

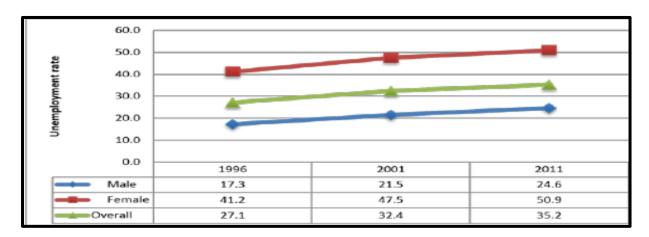


Figure 18: Youth unemployment rate of Tokologo local municipality.

(b) Description of the current land uses

The area earmarked for the proposed mining activity extends over thirty-six (36) properties as listed earlier, within the magisterial district of Lejweleputswa, situated on the south-eastern bank of the Vaal River. The primary land use of the earmarked properties is agriculture including livestock- and/or game farming, crop production (centre-pivot



irrigation), orchards, and dryland farming. The land use of some of the properties was also extended to include diamond mining and tourism.

As mentioned earlier, the Applicant proposes a surface use agreement with the property owners w that bar mining in the cultivated areas (pivots and/or orchards) of the earmarked properties. As shown in the figure below, large portions of the earmarked properties were already developed for agricultural use. When these areas (developed agricultural areas) are excluded from the allowable mining footprint (in accordance with the surface use agreement) approximately ±35% of the mining right footprint remains to be prospected and/or mined by the Applicant should a mining right be issued.

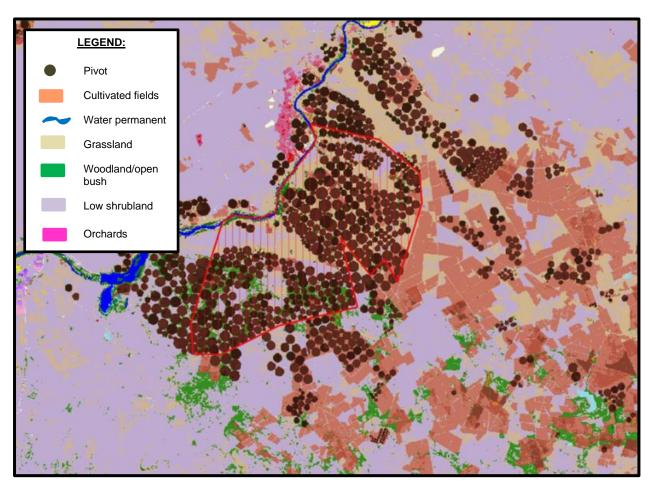


Figure 19: Land use of the study area where the mining footprint is shown by the red polygon.



(c) Description of specific environmental features and infrastructure on the site SPECIFIC ENVIRONMENTAL FEATURES

SITE SPECIFIC TOPOGRAPHY

The proposed mining area is situated along the south-eastern bank of the Vaal River within the Free State Province at an altitude that range between 1.195 - 1.278 mamsl. As mentioned earlier the topography of the study area is flat, with the elevation rising gradually in a south-easterly direction away from the riverbed. The figure below shows the elevation profile of the footprint area from the highest point in the south (1.278 mamsl) to the lower reaches of the Vaal River (1.195 mamsl).

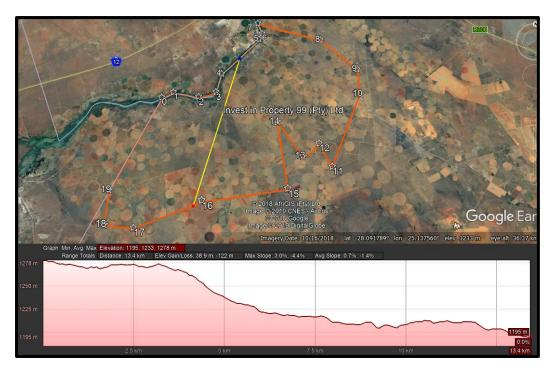


Figure 20: Elevation profile of the proposed mining area from the highest point in the south (1 278 mamsl) to the lower reaches of the Vaal River (1 195 mamsl).

SITE SPECIFIC GEOLOGY AND SOILS

The site specific geology and soils of the proposed mining area resembles that of the wider study area as discussed earlier.

The feasibility study done by Anmic diamonds, in 2016, on a portion of the farm Smithskraal 1519 determined that the thickness of the gravels ranges from 200 mm to 450/500 mm (averaging out at ±300 mm). The gravels consist of various varieties of quartz, jasper, agate and silicified wood etc. all good indicators. The geologist dated the



gravel bed at roughly 1 million years, with the silicified wood in the gravels dating back 280 million years.

ARS Geology Consulting and Mineralogical Services confirmed the presence of accessory gold particles in the diamondiferous gravels between Christiana and Warrenton in 2018.

SITE SPECIFIC HYDROLOGY

The hydrology of the proposed mining footprint is representative of the regional hydrology described for the study area earlier in this report. The Vaal River forms the north-western boundary of the proposed mining area. Further to this, the earmarked footprint harbors some drainage lines with associated floodplains and potential wetlands of importance.

According to the SANBI National Wetlands and FEPA information a few wetlands do occur within the study area as shown in the figure below. The wetlands mainly fall within one of the following categories:

- ▶ Floodplain Wetland: The mostly flat or gently sloping wetland area adjacent to and formed by a lowland or upland floodplain river, and subject to periodic inundation by overtopping of the channel bank (SANBI, 2009).
- Unchannelled Valley-Bottom Wetland: A mostly flat valley-bottom wetland area without a major channel running through it, characterised by an absence of distinct channel banks and the prevalence of diffuse flows, even during and after high rainfall events. Water inputs are typically from an upstream channel, as the flow becomes dispersed, and from adjacent slopes (if present) or groundwater. Water generally moves through the wetland in the form of diffuse surface flow and/or interflow (with some temporary containment of water in depressional areas), but the outflow can be in the form of diffuse or concentrated surface flow (SANBI, 2009).
- Valleyhead Seep: A gently-sloping, typically concave wetland area located on a valley floor at the head of a drainage line, with water inputs mainly from subsurface flow (although there is usually also a convergence of diffuse overland water flow in these areas during and after rainfall events). Horizontal, unidirectional (down-slope) movement of water in the form of interflow and diffuse surface flow dominates within a valleyhead seep, while water exits at the downstream end as concentrated surface flow where the valleyhead seep becomes a channel (SANBI, 2009).



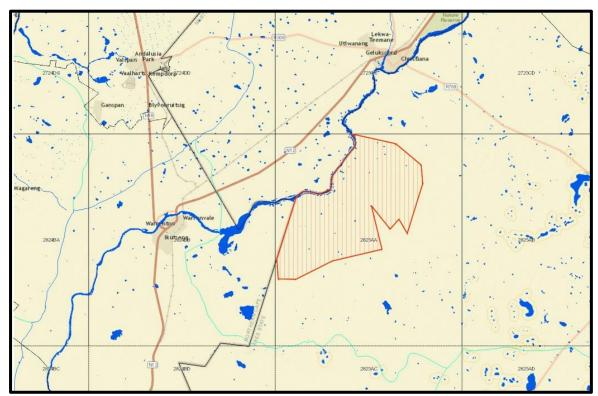


Figure 21: Map showing the location of wetland pockets (blue) within the proposed mining area (red polygon) (Image obtained from BGIS Map Viewer – National Wetlands and NFEPA).

As the proposed mining area is within 500 m of wetlands it requires a Water Use Licence in terms of Section 39 of the National Water Act,1998 (Act No. 36 of 1998) for water uses as defined in section 21 of the act. A hydrologist/wetland specialist will assess the significance of the footprint area in relation to wetlands and/or drainage areas of concern as part of the water use license application (WULA) process. The assessment that will provide the required information for water use licensing in terms of the NWA, 1998 will accompany the WULA application to the Department of Water and Sanitation.

SITE SPECIFIC AIR QUALITY AND NOISE AMBIANCE

Emission into the atmosphere is controlled by the National Environmental Management: Air Quality Act, 2004. The proposed mining activity does not trigger an application in terms of the said act, and emissions to be generated is expected to mainly entail dust due to the displacement of soil, processing of ROM, and transport of material on gravel roads. Noise will be generated as a result of the processing activities, as well as loading, stockpiling and transporting of material.

The impact of the proposed mining activity on the air quality and noise ambiance of the receiving environmental will be assessed during the EIA process to be discussed in detail



in the draft environmental impact assessment report (DEIAR). The discussion will also propose mitigation and management measures to address/minimise identified impacts.

SITE SPECIFIC GROUNDCOVER

The vegetation cover of the proposed mining footprint is representative of the regional groundcover described for the study area earlier in this report. Undisturbed/natural areas has vegetation representative of the Kimberley Thornveld, Schmidtsdrif Thornveld, and the Highveld Alluvial Vegetation type.

The site specific vegetation will be described in the DEIAR elaborating on the *status quo* with regard to vegetation cover, identification of CBA's, ESA's and other areas/species of concern. The discussion will also propose buffer zones, mitigation measures, and management actions to be considered during the EIA process. The findings of the study will be collated onto a sensitivity map to be overlain by the footprint of the proposed mining area.

SITE SPECIFIC CULTURAL AND HERITAGE ENVIRONMENT

The cultural and heritage environment with specific reference to archaeological- and palaeontological aspects will be assessed during the EIA process. Heritage Contracts and Archaeological Consulting (HCAC) was contracted to conduct a desktop heritage impact assessment (HIA) inclusive of a palaeontological opinion of the study area. The outcome of the study was if the recommendations are adhered to, HCAC is of the opinion that the project can be approved. Once mining impact areas are fixed the impacts resulting from this can be mitigated. This will be confirmed through the field visit in the next phase of the project.

If during the any stage of the project, any archaeological finds are made (e.g. graves, stone tools, and skeletal material), the operations must be stopped, and the archaeologist must be contacted for an assessment of the finds. Due to the subsurface nature of archaeological material and graves the possibility of the occurrence of unmarked or informal graves and subsurface finds cannot be excluded.

SITE SPECIFIC SOCIO-ECONOMIC ENVIRONMENT

A Social and Labour Plan (SLP) was submitted as part of the MR application of the Applicant and will be discussed in detail in the DEIAR. The SLP forms the basis for the implementation of programmes and projects as key activity drivers of the development and operation of the proposed mining activity in the Boshof area. It offers the building blocks



for future economic development and growth of the local area. The scope of the document offers the Applicant a platform to engage in the development of the local economy and community through a basis of human resource development, economic delivery, business development and community participation. The nature of the document is therefore aimed at the widest possible comprehension and stimulation for inputs.

The SLP notes that the Applicant proposes to have approximately 180 employees (30 employees per site) who will support approximately 576 dependents. Due to the fact that most of the employees will reside within Christiana, it is fair to presume that the majority of monthly earned salaries will be spent in the local area. Indirectly, through the payment for services and suppliers the mine also supports employment of the procurement partners.

SITE SPECIFIC EXISTING INFRASTRUCTURE

The infrastructure within the mining footprint include, but isn't limited to, the following:

- Fencing;
- Housing and supporting structures;
- Pivots:
- Power lines.
- Roads (public as well as private); and
- Water abstraction and storage infrastructure.

The proposed mining method is such that it can be moved away from build structures and existing infrastructure, thereby rendering the impact in this regard insignificant.

As mentioned earlier, approximately ±35% of the mining right footprint remains to be prospected and/or mined by the Applicant when the already developed areas are excluded from the application footprint.

Mitigation measures and management actions will be discussed in the DEIAR to protect the existing infrastructure in the footprint area against mining related impacts.

(d) Environmental and current land use map

(Show all environmental, and current land use features)

The environmental and current land use map is attached as Appendix 6.

i) Impacts Identified

(Provide a list of the potential impacts identified of the activities described in the initial site layout that will be undertaken, as informed by both the typical known impacts of such activities, and as informed by the consultants with affected parties together with the significance, probability and duration of the impacts)



Degree of Mitigation: Partial

The following potential impacts were identified for the main activities associated with each phase of the proposed project. The listed impacts must be treated as preliminary, to be expanded upon proper assessment of the study area during the EIA process. The significance rating was determined using the methodology as explained under *j*) *Methodology used in determining and ranking the significance of environmental impacts*. The impact rating listed below was determined for each impact prior to bringing the proposed mitigation measures into consideration. The degree of mitigation indicates the possibility of partial, full or no mitigation of the identified impact.

SITE ESTABLISHMENT:

Rating: Medium

Increased traffic on public and private access roads

			Consequence			Likelihood	Significance
Severity	Duration	Extent	Concoquence	Probability	Frequency	Liitoiiiiood	0.9
2	5	4	3.6	3	5	4	14.4

Visual intrusion as a result of site establishment

Rating: Medium Degree of Mitigation: Partial

			Consequence			Likelihood	Significance
Severity	Duration	Extent	Concequence	Probability	Frequency	Lincollinood	Organica
2	5	2	3	4	5	4.5	13.5

Loss of areas of agricultural importance

Rating: Low-Medium Degree of Mitigation: Fully Mitigated

			Consequence			Likelihood	Significance
Severity	Duration	Extent	0011004001100	Probability	Frequency	2	o.goa.ioo
4	5	4	4.3	3	1	2	8.6

Potential negative impact on the Vaal River and/or wetlands within the affected area

Rating: Medium Degree of Mitigation: Fully Mitigated

			Consequence			Likelihood	Significance
Severity	Duration	Extent	Concoquence	Probability	Frequency	Liitoiiiiood	o.gou
5	5	5	5	3	1	2	10

Potential impact on fauna within footprint area

Rating: Low Degree of Mitigation: Fully Mitigated

			Consequence			Likelihood	Significance
Severity	Duration	Extent	Concoquones	Probability	Frequency	Liitoiiiiood	o.goa.ioo
2	5	2	3	2	1	1.5	4.5



Potential impact on areas/infrastructure of heritage or cultural concern

Rating: Low-Medium

Degree of Mitigation: Fully Mitigated

			Consequence			Likelihood	Significance
Severity	Duration	Extent		Probability	Frequency		o.g
5	5	5	5	2	1	1.5	7.5



Potential impact on existing infrastructure within the footprint area.

Rating: Low-Medium

Degree of Mitigation: Fully Mitigated

				Consequence			Likelihood	Significance
Severi	ty [Duration	Extent		Probability	Frequency		o.go
4		5	4	4.3	3	1	2	8.6

Increased and continued work opportunities to local residents (Positive Impact)

Rating: Medium-High

Degree of Mitigation: N/A

			Consequence			Likelihood	Significance
Severity	Duration	Extent	00110094001100	Probability	Frequency	2	o.gou
1	5	5	3.6	5	5	5	18

Diversified income to landowners (Positive Impact)

Rating: Medium

Degree of Mitigation: N/A

			Consequence			Likelihood	Significance
Severity	Duration	Extent	Concoquence	Probability	Frequency	Lintoiii 100a	Organicanos
1	5	3	3	5	3	4	12

STRIPPING AND STOCKPILING OF TOPSOIL OF THE MINING AREA:

Dust nuisance caused by the disturbance of soil

Rating: Low-Medium

Degree of Mitigation: Fully Mitigated

			Consequence			Likelihood	Significance
Severity	Duration	Extent	00110094001100	Probability	Frequency	2	o.gou
3	2	2	2.3	4	2	3	6.9

Noise nuisance caused by earthmoving machinery

Rating: Low-Medium

Degree of Mitigation: Partial

				Consequence			Likelihood	Significance
Se	everity	Duration	Extent	30.10090.100	Probability	Frequency		o.gou
	2	2	2	2	4	2	3	6

Potential infestation of the topsoil heaps with weeds or invader plant species

Rating: Medium

Degree of Mitigation: Fully Mitigated

			Consequence			Likelihood	Significance
Severity	Duration	Extent	Concoquence	Probability	Frequency	Liitoiiiilood	o.gou
3	5	4	4	4	2	3	12



Loss/contamination of stockpiled topsoil

Rating: Low-Medium Degree of Mitigation: Fully Mitigated

			Consequence			Likelihood	Significance
Severity	Duration	Extent	30.10090.100		Frequency		o.go.
3	5	1	3	4	2	3	9

Potential contamination of construction area and surface runoff as a result of hydrocarbon spillages

Rating: Medium Degree of Mitigation: Fully Mitigated

			Consequence			Likelihood	Significance
Severity	Duration	Extent	Concoquono	Probability	Frequency	Lincollinood	orginilounoo
4	4	2	3.3	4	3	3.5	11.6

Potential erosion of denuded areas.

Rating: Low-Medium Degree of Mitigation: Fully Mitigated

				Consequence			Likelihood	Significance
	Severity	Duration	Extent	Concoquence	Probability	Frequency	2	o.gou
Ī	4	5	1	3.3	4	2	3	9.9

EXCAVATION AND LOADING:

Safety risk posed by open excavations.

Rating: Medium Degree of Mitigation: Fully Mitigated

			Consequence			Likelihood	Significance
Severity	Duration	Extent	Concoquence	Probability	Frequency	2	o.gou
4	5	1	3.3	4	5	4.5	14.9

Potential flooding of excavations.

Rating: Low Degree of Mitigation: Partial

			Consequence			Likelihood	Significance
Severity	Duration	Extent	Consequence	Probability	Frequency	Likeliilood	olgililicance
3	1	1	1.6	3	2	2.5	4

Dust nuisance due to the movement of earthmoving equipment.

Rating: Medium Degree of Mitigation: Fully Mitigated

			Consequence			Likelihood	Significance
Severity	Duration	Extent	Concoquence	Probability	Frequency	2	o.goa
3	4	2	3	4	5	4.5	13.5



Noise nuisance generated by earthmoving equipment

Rating: Medium Degree of Mitigation: Partial

			Consequence			Likelihood	Significance
Severity	Duration	Extent	30.10090.100	Probability	Frequency		o.gou
2	4	2	2.6	3	5	4	10.4

Potential contamination of surface runoff as a result of hydrocarbon spillages.

Rating: Medium Degree of Mitigation: Fully Mitigated

			Consequence			Likelihood	Significance
Severity	Duration	Extent	Concoquence	Probability	Frequency	Liitoiiiiood	o.gou
4	4	2	3.3	4	3	3.5	11.6

Degradation of access roads.

Rating: Medium-High Degree of Mitigation: Fully Mitigated

			Consequence			Likelihood	Significance
Severity	Duration	Extent	Concoquence	Probability	Frequency		O.gou
4	5	4	4.3	4	5	4.5	19.4

PROCESSING OF GRAVEL:

Increased water use within the study area.

Rating: High Degree of Mitigation: Partial

			Consequence			Likelihood	Significance
Severity	Duration	Extent	Concequence	Probability	Frequency	Lincollinood	Organicanos
4	5	5	4.6	5	5	5	23

Dust nuisance generated at the processing area

Rating: Medium Degree of Mitigation: Fully Mitigated

			Consequence			Likelihood	Significance
Severity	Duration	Extent	30.10090.100	Probability	Frequency		o.gou
3	4	2	3	4	5	4.5	13.5

Noise nuisance stemming from the processing activities

Rating: Medium Degree of Mitigation: Partial

			Consequence			Likelihood	Significance
Severity	Duration	Extent	Concoquence	Probability	Frequency	Liitoiiiiood	o.goaoo
2	4	2	2.6	3	5	4	10.4



Safety risk posed by settling ponds

Rating: Medium Degree of Mitigation: Fully Mitigated

			Consequence			Likelihood	Significance
Severity	Duration	Extent	000040000	Probability	Frequency		o.go
3	4	1	2.6	4	5	4.5	11.7

Potential contamination of environment as a result of improper waste disposal

Rating: Medium Degree of Mitigation: Fully Mitigated

			Consequence			Likelihood	Significance
Severity	Duration	Extent	Concoquence	Probability	Frequency	Liitoiiiiood	o.gou
4	4	2	3.3	4	3	3.5	11.6

TRANSPORT OF CONCENTRATE TO RECOVERY PLANT:

Increased traffic along the public and private access roads.

Rating: Medium Degree of Mitigation: Partial

			Consequence			Likelihood	Significance
Severity	Duration	Extent	30.10090.100	Probability	Frequency		o.gou
2	5	4	3.6	4	3	3.5	12.6

Overloading of trucks impact road infrastructure

Rating: Medium Degree of Mitigation: Fully Mitigated

			Consequence			Likelihood	Significance
Severity	Duration	Extent	00110094001100	Probability	Frequency	2	o.goa.ioo
3	5	5	4.3	2	3	2.5	10.8

Increased income generated within the Tokologo municipal area (Positive Impact)

Rating: Medium-High Degree of Mitigation: N/A

			Consequence			Likelihood	Significance
Severity	Duration	Extent		Probability	Frequency		o.gou
1	5	5	3.6	5	5	5	18

Contribution of mine to local economic development (Positive Impact)

Rating: Medium-High Degree of Mitigation: N/A

			Consequence			Likelihood	Significance
Severity	Duration	Extent	Concoquence	Probability	Frequency	Liitoiiiiood	o.gou
1	5	5	3.6	5	5	5	18



BACKFILLING OF EXCAVATIONS:

Dust nuisance generated as a result of the rehabilitation/landscaping activities

Rating: Low Degree of Mitigation: Fully Mitigated

			Consequence			Likelihood	Significance
Severity	Duration	Extent	200040000	Probability	Frequency		o.gou
2	1	2	1.6	3	1	2	3.2

Noise nuisance caused by machinery during the decommissioning phase.

Rating: Low Degree of Mitigation: Partial

			Consequence			Likelihood	Significance
Severity	Duration	Extent	00110094001100	Probability	Frequency		o.goa.icc
2	1	2	1.6	3	1	2	3.2

Potential safety risk posed by unrehabilitated excavations.

Rating: Medium Degree of Mitigation: Fully Mitigated

			Consequence			Likelihood	Significance
Severity	Duration	Extent	200040000	Probability	Frequency		o.gou
4	5	1	3.3	4	5	4.5	14.9

Potential increase in the risk of soil erosion from reinstated but denuded areas

Rating: Medium Degree of Mitigation: Fully Mitigated

			Consequence			Likelihood	Significance
Severity	Duration	Extent	Concoquence	Probability	Frequency	2	o.goanoo
4	4	1	3	4	5	4.5	13.5

Potential infestation of the reinstated areas by weeds and invader plant species

Rating: Medium Degree of Mitigation: Fully Mitigated

			Consequence			Likelihood	Significance
Severity	Duration	Extent	30.10090.100	Probability	Frequency		o.gou
4	4	1	3	5	2	3.5	10.5

Potential contamination of environment as a result of improper waste disposal

Rating: Medium Degree of Mitigation: Fully Mitigated

			Consequence			Likelihood	Significance
Severity	Duration	Extent	Concoquence	Probability	Frequency	Liitoiiiilood	o.gou
4	4	2	3.3	4	5	4.5	14.9



Return of the rehabilitated area to agricultural land use (Positive Impact)

Rating: Medium-High Degree of Mitigation: N/A

			Consequence			Likelihood	Significance
Severity	Duration	Extent		Probability	Frequency	Lincolliloca	
1	5	5	3.6	5	5	5	18

REHABILITATION OF PROCESSING AREA:

Dust nuisance generated as a result of the rehabilitation/landscaping activities

Rating: Low Degree of Mitigation: Fully Mitigated

			Consequence			Likelihood	Significance
Severity	Duration	Extent	00110094001100	Probability	Frequency	2	o.goa
2	1	2	1.6	3	1	2	3.2

Noise nuisance caused by machinery during the decommissioning phase.

Rating: Low Degree of Mitigation: Partial

			Consequence			Likelihood	Significance
Severity	Duration	Extent	Concoquono	Probability	Frequency	Liitoiii100a	Olgimiounico
2	1	2	1.6	3	1	2	3.2

Potential increase in the risk of soil erosion from reinstated but denuded areas

Rating: Medium Degree of Mitigation: Fully Mitigated

			Consequence			Likelihood	Significance
Severity	Duration	Extent	Concoquence	Probability	Frequency	Liitoiiiiood	o.goaoo
4	4	1	3	4	5	4.5	13.5

Potential infestation of the reinstated areas by weeds and invader plant species

Rating: Medium Degree of Mitigation: Fully Mitigated

			Consequence			Likelihood	Significance
Severity	Duration	Extent	Consequence	Probability	Frequency	2	o.goa.ioo
4	4	1	3	5	2	3.5	10.5

Potential contamination of environment as a result of improper waste disposal

Rating: Medium Degree of Mitigation: Fully Mitigated

			Consequence			Likelihood	Significance
Severity	Duration	Extent	Concoquence	Probability	Frequency	2	o.goa
4	4	2	3.3	4	5	4.5	14.9



Potential use of the settling ponds for water storage or aquaculture purposes (Positive Impact)

Rating: Medium Degree of Mitigation: N/A

			Consequence			Likelihood	Significance
Severity	Duration	Extent	0011004001100	Probability	Frequency		o.goa.ioo
1	5	4	3.3	4	5	4.5	14.9

Return of the rehabilitated area to agricultural land use (Positive Impact)

Rating: Medium-High Degree of Mitigation: N/A

			Consequence			Likelihood	Significance
Severity	Duration	Extent	Concoquence	Probability	Frequency	Liitoiiiiood	o.goaoo
1	5	5	3.6	5	5	5	18

j) Methodology used in determining the significance of environmental impacts

(Describe how the significance, probability, and duration of the aforesaid identified impacts that were identified through the consultation process was determined in order to decide the extent to which the initial site layout needs revision)

Methodology for the assessment of the potential environmental, social and cultural impacts

DEFINITIONS AND CONCEPTS:

Environmental Significance:

The concept of significance is at the core of impact identification, evaluation and decision-making. The concept remains largely undefined and there is no international consensus on a single definition. The following common elements are recognized from the various interpretations:

- Environmental significance is a value judgment
- The degree of environmental significance depends on the nature of the impact
- The importance is rated in terms of both biophysical and socio-economic values
- Determining significance involves the amount of change to the environment perceived to be acceptable to affected communities.

Significance can be differentiated into impact magnitude and impact significance. Impact magnitude is the measurable change (i.e. intensity, duration and likelihood). Impact significance is the value placed on the change by different affected parties (i.e. level of acceptability) (DEAT (2002) Impact Significance, Integrated Environmental Management, Information Series 5).

The concept of risk has two dimensions, namely the consequence of an event or set of circumstances, and the likelihood of particular consequences being realised (Environment Australia (1999) Environmental Risk Management).

Impact

The positive or negative effects on human well-being and / or the environment.



Consequence

The intermediate or final outcome of an event or situation OR it is the result, on the environment, of an event.

Likelihood

A qualitative term covering both probability and frequency.

Frequency

The number of occurrences of a defined event in a given time or rate.

Probability

The likelihood of a specific outcome measured by the ratio of a specific outcome to the total number of possible outcomes.

Environment

Surroundings in which an organisation operates, including air, water, land, natural resources, flora, fauna, humans and their interrelation (ISO 14004, 1996).

Methodology that will be used

The environmental significance assessment methodology is based on the following determination:

Environmental Significance = Overall Consequence x Overall Likelihood

Determination of Overall Consequence

Consequence analysis is a mixture of quantitative and qualitative information and the outcome can be positive or negative. Several factors can be used to determine consequence. For the purpose of determining the environmental significance in terms of consequence, the following factors were chosen: Severity/Intensity, Duration and Extent/Spatial Scale. Each factor is assigned a rating of 1 to 5, as described in the tables below.

Determination of Severity / Intensity

Severity relates to the nature of the event, aspect or impact to the environment and describes how severe the aspects impact on the biophysical and socio-economic environment.



Table 7: Table to be used to obtain an overall rating of severity, taking into consideration the various criteria.

Type of criteria			Rating		
	1	2	3	4	5
Quantitative	0-20%	21-40%	41-60%	61-80%	81-100%
Qualitative	Insignificant /	Small /	Significant/	Great/ Very	Disastrous
	Non-harmful	Potentially	Harmful	harmful	Extremely
		harmful			harmful
Social/	Acceptable /	Slightly tolerable	Intolerable/	Unacceptable /	Totally
Community	I&AP satisfied	/	Sporadic	Widespread	unacceptable /
response		Possible	complaints	complaints	Possible legal
		objections			action
Irreversibility	Very low cost to	Low cost to	Substantial cost	High cost to	Prohibitive cost
	mitigate/	mitigate	to mitigate/	mitigate	to mitigate/
	High potential to		Potential to		Little or no
	mitigate impacts		mitigate		mechanism to
	to level of		impacts/		mitigate impact
	insignificance/		Potential to		Irreversible
	Easily reversible		reverse impact		
Biophysical	Insignificant	Moderate	Significant	Very significant	Disastrous
(Air quality,	change /	change /	change /	change /	change /
water quantity	deterioration or	deterioration or	deterioration or	deterioration or	deterioration or
and quality,	disturbance	disturbance	disturbance	disturbance	disturbance
waste					
production,					
fauna and					
flora)					

Determination of Duration

Duration refers to the amount of time that the environment will be affected by the event, risk or impact, if no intervention e.g. remedial action takes place.

Table 8: Criteria for the rating of duration.

Rating	Description			
1	Up to ONE MONTH			
2	ONE MONTH to THREE MONTHS (QUARTER)			
3	THREE MONTHS to ONE YEAR			
4	ONE to TEN YEARS			
5	Beyond TEN YEARS			



Determination of Extent/Spatial Scale

Extent or **spatial scale** is the area affected by the event, aspect or impact.

Table 9: Criteria for the rating of extent / spatial scale.

Rating	Description				
1	Immediate, fully contained area				
2	Surrounding area				
3	Within Business Unit area of responsibility				
4	Within the farm/neighboring farm area				
5	Regional, National, International				

Determination of Overall Consequence

Overall consequence is determined by adding the factors determined above and summarized below, and then dividing the sum by 3.

Table 10: Example of calculating overall consequence.

Consequence	Rating	
Severity	Example 4	
Duration	Example 2	
Extent	Example 4	
SUBTOTAL	10	
TOTAL CONSEQUENCE: (Subtotal divided by 3)	3.3	

Determination of Likelihood:

The determination of likelihood is a combination of Frequency and Probability. Each factor is assigned a rating of 1 to 5, as described below.

Determination of Frequency

Frequency refers to how often the specific activity, related to the event, aspect or impact, is undertaken.

Table 11: Criteria for the rating of frequency.

Rating	Description			
1	Once a year or once/more during operation			
2	Once/more in 6 Months			
3	Once/more a Month			
4	Once/more a Week			
5	Daily			



Determination of Probability

Probability refers to how often the activity or aspect has an impact on the environment.

Table 12: Criteria for the rating of probability.

Rating	Description			
1	Almost never / almost impossible			
2	Very seldom / highly unlikely			
3	Infrequent / unlikely / seldom			
4	Often / regularly / likely / possible			
5	Daily / highly likely / definitely			

Overall Likelihood

Overall likelihood is calculated by adding the factors determined above and summarized below, and then dividing the sum by 2.

Table 13: Example of calculating overall likelihood.

Consequence	Rating
Frequency	Example 4
Probability	Example 2
SUBTOTAL	6
TOTAL LIKELIHOOD	3
(Subtotal divided by 2)	3

Determination of Overall Environmental Significance:

The multiplication of overall consequence with overall likelihood will provide the environmental significance, which is a number that will then fall into a range of **LOW**, **LOW-MEDIUM**, **MEDIUM**, **MEDIUM-HIGH** or **HIGH**, as shown in the table below.

Table 14: Determination of overall environmental significance.

Significance or Risk	Low	Low- Medium	Medium	Medium- High	High
Overall Consequence					
X	1 - 4.9	5 - 9.9	10 - 14.9	15 – 19.9	20 - 25
Overall Likelihood					

Qualitative description or magnitude of Environmental Significance

This description is qualitative and is an indication of the nature or magnitude of the Environmental Significance. It also guides the prioritizations and decision making process associated with this event, aspect or impact.



Table 15: Description of environmental significance and related action required.

Significance	Low	Low-Medium	Medium	Medium-High	High
Impact Magnitude	Impact is of very	Impact is of low	Impact is real,	Impact is real and	Impact is of the
	low order and	order and	and potentially	substantial in	highest order
	therefore likely to	therefore likely to	substantial in	relation to other	possible.
	have very little	have little real	relation to other	impacts. Pose a	Unacceptable.
	real effect.	effect.	impacts. Can	risk to the	Fatal flaw.
	Acceptable.	Acceptable.	pose a risk to	company.	
			company	Unacceptable	
Action Required	Maintain current	Maintain current	Implement	Improve	Implement
	management	management	monitoring.	management	significant
	measures.	measures.	Investigate	measures to	mitigation
	Where possible	Implement	mitigation	reduce risk.	measures or
	improve.	monitoring and	measures and		implement
		evaluate to	improve		alternatives.
		determine	management		
		potential increase	measures to		
		in risk.	reduce risk,		
		Where possible	where possible.		
		improve			

Based on the above, the significance rating scale has been determined as follows:

HIGH

Of the highest order possible within the bounds of impacts which could occur. In the case of negative impacts, there would be no possible mitigation and / or remedial activity to offset the impact at the spatial or time scale for which it was predicted. In the case of positive impacts, there is no real alternative to achieving the benefit.

MEDIUM-HIGH

Impacts of a substantial order. In the case of negative impacts, mitigation and / or remedial activity would be feasible but difficult, expensive, time-consuming or some combination of these. In the case of positive impacts, other means of achieving this benefit would be feasible, but these would be more difficult, expensive, time-consuming or some combination of these.

MEDIUM

Impact would be real but not substantial within the bounds of those, which could occur. In the case of negative impacts, mitigation and / or remedial activity would be both feasible and fairly easily possible, In case of positive impacts; other means of achieving these benefits would be about equal in time, cost and effort.

LOW-MEDIUM

Impact would be of a low order and with little real effect. In the case of negative impacts, mitigation and / or remedial activity would be either easily achieved of little would be required, or both. In case of positive impacts alternative means for achieving this benefit would likely be easier, cheaper, more effective, less time-consuming, or some combination of these.



LOW

Impact would be negligible. In the case of negative impacts, almost no mitigation and or remedial activity would be needed, and any minor steps, which might be needed, would be easy, cheap and simple. In the case of positive impacts, alternative means would almost all likely be better, in one or a number of ways, than this means of achieving the benefit

INSIGNIFICANT There would be a no impact at all – not even a very low impact on the system or any of its parts.

k) The positive and negative impacts that the proposed activity (in terms of the initial site layout) and alternatives will have on the environment and the community that may be affected.

(Provide a discussion in terms of advantages and disadvantages of the initial site layout compared to alternative layout options to accommodate concerns raised by affected parties)

The preferred site alternative identified by the Applicant, named Site Alternative 1 in this document, entails the mining of an area that corresponds to the approved prospecting right (FS30/5/1/1/2/474PR) area. SA1 was identified during the planning phase by the Applicant and project team, as the preferred and only viable site alternative based on the evaluation of the prospecting results and due to the following:

- The prospecting results (to date) have shown that the prospecting footprint area has a high potential to yield diamondiferous gravel. Prospecting has however also shown that the presence of diamondiferous gravel is highly variable and cannot be projected based on the amount of prospecting done to date. The Applicant therefore desires the proposed mining right to incorporate the entire prospecting right area as this will allow additional time for prospecting and mining of the resource within the remaining footprint.
- The operation of all minor areas will be in accordance with the conditions of a surface use agreement to be signed by the Applicant and landowner prior to the commencement of mining.
- Although a site alternative for the major mining area (20 207.3968 ha) is not deemed viable, site alternatives are possible within the boundary of the major mining area, as the minor areas (±2 ha) will be moved in between areas of agricultural importance, buffer zones and no-go areas, and any other sensitive areas identified during the EIA process. Exclusion areas will be defined in the environmental impact assessment report.

Should viable site alternatives be identified during the EIA process, the project team will heed the suggestions, and investigate the possible implementation thereof.



Project Alterative 1 entails the winning of alluvial diamonds and gold from minor areas (±2 ha) to be operated within the footprint of the major footprint area (20 207.3968 ha). The current project alternative proposes the simultaneous operation of six (6) minor areas through opencast and stripmining methods, with the concentrate, recovered at the processing plant, transported to an off-site recovery plant. The operation of all minor areas will be in accordance with the conditions of the surface use agreement to be signed by the Applicant and landowner prior to the commencement of mining. PA1 entails the disturbance of ±0.06% of the proposed footprint area at any given time as concurrent rehabilitation is proposed. Additional project alternatives can be considered during the EIA process as supplementary information is obtained from the specialist studies, and the stakeholders and I&AP's contribute their knowledge towards the proposed project.

As with the project alternatives, technology and design alternatives will be considered during the EIA process and discussed in the DEIAR.

Currently, the following potential impacts were identified that may have a negative impact on the receiving environment:

- Increased traffic on public and private access roads;
- Visual intrusion as a result of site establishment;
- Loss of areas of agricultural importance;
- Potential negative impact on the Vaal River and/or wetlands within the affected area;
- Potential impact on fauna within footprint area;
- Potential impact on areas/infrastructure of heritage or cultural concern;
- Potential impact on existing infrastructure within the footprint area;
- Dust nuisance caused by the disturbance of soil;
- Noise nuisance caused by earthmoving machinery and processing infrastructure;
- Potential infestation of the topsoil heaps with weeds or invader plant species;
- Loss/contamination of stockpiled topsoil;
- Potential contamination of construction area and surface runoff as a result of hydrocarbon spillages;
- Potential erosion of denuded areas;
- Safety risk posed by open excavations and settling ponds;
- Potential flooding of excavations;
- Degradation of access roads;
- Increased water use within the study area;
- Overloading of trucks impact road infrastructure; and
- Potential contamination of environment as a result of improper waste disposal.



The potential positive impacts associated with the proposed project includes:

- Increased and continued work opportunities to local residents.
- Diversified income to landowners.
- Contribution of mine to local economic development.
- Return of the rehabilitated area to agricultural land use; and
- Potential use of the settling ponds for water storage or aquaculture purposes.

I) The possible mitigation measures that could be applied and the level of risk

(With regard to the issues and concerns raised by affected parties provide a list of the issues raised and an assessment/discussion of the mitigations or site layout alternatives available to accommodate or address their concerns, together with an assessment of the impacts or risks associated with the mitigation or alternatives considered).

In light of the above listed impacts that may have a negative impact on the study area, the following preliminary mitigation measures are proposed to address/minimize the resulting impacts:

Increased traffic on public and private access roads:

- Mining related equipment must overnight at a designated parking area within the processing area, to reduce the number of vehicles/equipment driving on the public and private access roads.
- The speed of all mining equipment/vehicles must be restrictions to 40 km/h on internal farm roads and 60 km/h on the public roads.
- ▶ The mitigation measures associated with this impact must be expanded upon as part of the proposed traffic assessment of the EIA process.

Visual Mitigation:

- The site must have a neat appearance and be kept in good condition at all times.
- Mining equipment must be stored neatly in dedicated areas when not in use;
- The screening of mining infrastructure must be considered;
- The right holder must limit vegetation removal, and stripping of topsoil may only be done immediately prior to the mining/use of a specific area;
- The stockpile areas must be managed to prevent excessive storage periods of overburden material;
- Upon decommissioning of a minor area, the site must be rehabilitated and topsoiled to reduce the visual impact of the mining activities and return the area to its prior status.

Loss of areas of agricultural importance:

- The exclusion of agricultural active areas must be defined in the surface use agreement, to be signed by the Applicant with each landowner, prior to commencement of the mining activities.
- Upon decommission of a minor area, the disturbed footprint has to be reinstated to its prior or better status, in order to allow it to be used for agricultural purposes.



Potential negative impact on the Vaal River and/or wetlands within the affected area:

- ▶ Buffer areas must be demarcated, sign posted and managed as no-go area around wetlands identified within the footprint of any minor area prior to commencement of the mining activities.
- Any channelized flow off of mining areas must be slowed, and storm water management infrastructure must be implemented.
- The mitigation measures associated with this impact must be expanded upon as part of the hydrology assessment and associated EIA process.

Potential impact on fauna within footprint area:

- Site management must ensure no fauna is caught, killed, harmed, sold or played with at the mining area;
- Workers must be instructed to report any animals that may be trapped in the working area;
- No snares may be set or nests raided for eggs or young;
- The mitigation measures associated with this impact must be expanded upon as part of the ecological assessment and associated EIA process.

Potential impact on areas/infrastructure of heritage or cultural concern:

- If during the pre-site establishment phase, site establishment-, operations- or closure phases of this project, any person employed by the developer, one of its subsidiaries, contractors and subcontractors, or service provider, finds any artefact of cultural significance or heritage site, this person must cease work at the site of the find and report this find to their immediate supervisor, and through their supervisor to the senior on-site manager;
- It is the responsibility of the senior on-site Manager to make an initial assessment of the extent of the find, and confirm the extent of the work stoppage in that area;
- The senior on-site Manager must inform the ECO (within the first hour of discovery) of the chance find and its immediate impact on operations. The ECO must then contact a professional archaeologist for an assessment of the finds who must notify the South African Heritage Resources Agency (SAHRA);
- Work may only commence once the area was cleared by SAHRA;
- The mitigation measures associated with this impact must be expanded upon as part of the heritage- and palaeontological impact assessment and associated EIA process.

Mitigation of negative impacts to existing infrastructure:

- Mining may not endanger/damage the existing infrastructure on the farms within the mining boundary without prior written permission obtained from the land/infrastructure owner. Such permission must be filed for auditing purposes.
- ▶ Damage caused to non-mining related infrastructure due to mining related activities must be repaired/replaced by the Applicant on his/her own cost.



- The following mitigation measures must be implemented with regard to Eskom power reticulation infrastructure:
 - No building may be erected within 9 (NINE) metres from either side of the centre line from any Eskom 11 / 22kV power line crossing the property involved or within 6 (SIX) metres from any structure supporting mechanism.
 - No building may be erected within 3 (THREE) metres from any Eskom underground cable.
 - The location of the cable from the Eskom transformer to the distribution box must be pointed out to the contractor by the owner and is the owner's responsibility.
 - A copy of this letter / documentation must be handed to the contractor who must have it available on site.
 - That existing Eskom power lines and infrastructure are acknowledged as established infrastructure on the properties and any rerouting or relocation would be for the cost of the applicant/developer.
 - That Eskom rights or servitudes, including agreements with any of the landowners, obtained
 for the operation and maintenance of these existing power lines and infrastructure be
 acknowledged and honoured throughout its lifecycle which include, but are not limited to:
 - i. Having 24 hour access to its infrastructure according to the rights mentioned above.
 - ii. To perform maintenance (structural as well as servitude vegetation management) on its infrastructure according to its maintenance programmes and schedules.
 - iii. To upgrade or refurbish its existing power lines and infrastructure as determined by Eskom.
 - iv. To perform any other activity not listed above to ensure the safe operation and maintenance of the Eskom power lines or infrastructure.
 - v. Eskom shall not be liable for the death or injury of any person, or for loss of or damage to any property, whether as a result of the encroachment or use of the area where Eskom has its services, by the applicant, his/her agent, contractors, employees, successors in title and assignee.
 - vi. The applicant indemnifies Eskom against loss, claims or damages, including claims pertaining to interference with Eskom services, apparatus or otherwise.
 - vii. Eskom shall at all times have unobstructed access to and egress from its services.
 - viii. Any development which necessitates the relocation of Eskom's services will be to the account of the developer.

Dust emissions associated with the project:

The liberation of dust into the surrounding environment must be effectively controlled by the use of, inter alia, water spraying and/or other dust-allaying agents.



- The roads and stockpile areas must be sprayed with water or an environmentally friendly dustallaying agent that contains no PCB's (e.g. DAS products) if dust is generated above acceptable limits.
- The site manager must ensure continuous assessment of all dust suppression equipment to confirm its effectiveness in addressing dust suppression.
- Speed on the gravel roads must be limited to 40 km/h to prevent the generation of excessive dust.
- The crusher plant must have operational water sprayers to alleviate dust generation from the conveyor belts.
- Areas devoid of vegetation, which could act as a dust source, must be minimized and vegetation removal may only be done immediately prior to mining.
- Topsoil stockpiles must be covered alternatively planted with indigenous grass species to minimize exposed surface areas, and reduce windblown dust from the site. The vegetation will further assist in capturing wind born dust and minimizing the spread of dust from the site.
- Compacted dust must weekly be removed from the crusher plant to eliminate the dust source.
- The Applicant must implement a dust management plan and conduct fall-out dust monitoring (if deemed necessary) on site to accurately determine the site specific dust levels.
- Weather conditions must be taken into consideration upon commencement of daily operations. Limiting operations during windy periods will reduce airborne dust and resulting impacts.
- Dust generated from the stripping of topsoil and mining operations shall comply with the National Dust Control Regulations, GN No R827 promulgated in terms of NEM:AQA (Act 39 of 2004) and ASTM D1739 (SANS 1137:2012).
- Best practice measures shall be implemented during the stripping of topsoil, processing and stockpiling activities in order to minimize potential dust impacts.

Noise mitigation measures:

- All mining related vehicles must be equipped with silencers and maintained in a road worthy condition in terms of the National Road Traffic Act, 1996 (Act No 93 of 1996).
- Best practice measures shall be implemented in order to minimize potential noise impacts.
- The Applicant must ensure that employees and staff conduct themselves in an acceptable manner while on site.
- Employees will not be allowed to reside on site.
- No load music may be allowed on site.
- A qualified occupational hygienist must be contracted to quarterly monitor and report on the personal noise exposure of the employees working at the mine. The monitoring must be done in accordance with the SANS 10083:2004 (Edition 5) sampling method as well as NEM:AQA, 2004, SANS 10103:2008.



Weeds and invader plants mitigation measures:

- An invasive plant species management plan must be implemented at the site to ensure the management and control of all species regarded as Category 1a and 1b invasive species in terms of NEM:BA (National Environmental Management: Biodiversity Act 10 of 2004 and regulations applicable thereto). Weed/alien clearing must be done on an ongoing basis throughout the life of the mining activities.
- Management must take responsibility to control declared invader or exotic species on the rehabilitated areas. The following control methods can be used:
 - The plants can be uprooted, felled or cut off and can be destroyed completely.
 - The plants can be treated chemically by a registered PCO through the use of an herbicide recommended for use by the PCO in accordance with the directions for the use of such an herbicide.
- All stockpiles must to be kept free of weeds.

Loss/contamination of stockpiled topsoil:

- The first 300 mm of topsoil must be removed and stored within a designated, signposted stockpile area. Stockpiled topsoil must be protected from erosion and mixing with other material. The topsoil must be used to cover the rehabilitated area and improve the establishment of natural vegetation;
- Topsoil stockpiles must be kept free of weeds;
- Topsoil stockpiles must be placed on a levelled area and measures must be implemented to safeguard the piles from being washed away in the event of heavy rains/storm water;
- Topsoil heaps may not exceed 1.5 m in order to preserve micro-organisms within the topsoil, which can be lost due to compaction and lack of oxygen;
- Storm- and runoff water must be diverted around the stockpile area to prevent erosion.

Waste Management:

- Regular vehicle maintenance must be done at the site workshop. If emergency repairs are required on equipment not able to move to the workshop, drip trays must be present. All waste products must be disposed of in a 200 liter closed container/bin to be removed from the emergency service area to the workshop in order to ensure proper disposal.
- Any effluents containing oil, grease or other industrial substances must be collected in a suitable receptacle and removed from the site, either for resale or for appropriate disposal at a recognized facility.
- Spills must be cleaned up immediately (within the first hour of occurrence) to the satisfaction of the Regional Manager (DMRE) by removing the spillage together with the polluted soil and by disposing it at a recognized facility. Proof must be filed.



- Suitable covered receptacles must be available at all times and conveniently placed for the disposal of waste.
- Non-biodegradable refuse such as glass bottles, plastic bags, metal scrap, etc, must be stored in a container with a closable lid at a collecting point to be collected at least once a month and disposed of at a recognized landfill site. Specific precautions must be taken to prevent refuse from being dumped on or in the vicinity of the mine area.
- Biodegradable refuse must be handled as indicated above.

Storm water handling:

- Storm water must be diverted around the topsoil heaps, mining area and access roads to prevent erosion and loss of material.
- ► Channeled run-off from active or un-rehabilitated mine areas must be slowed through the installation of temporary sediment traps, such as small sand bag impoundments. The impounding structures must still allow all water to return to the natural river channels.
- All activities must be conducted only in accordance with the Best Practice Guideline for small scale mining that relates to storm water management, erosion and sediment control and waste management, developed by the Department of Water and Sanitation (DWS), and any other conditions which that Department may impose:
 - Clean water (e.g. rainwater) must be kept clean and be routed to a natural watercourse by a system separate from the dirty water system. You must prevent clean water from running or spilling into dirty water systems.
 - Dirty water must be collected and contained in a system separate from the clean water system.
 - Dirty water must be prevented from spilling or seeping into clean water systems.
 - A storm water management plan must apply for the entire life cycle of the mine and over different hydrological cycles (rainfall patterns).
 - The statutory requirements of various regulatory agencies and the interests of stakeholders must be considered and incorporated into the storm water management plan.

Safety risk posed by open excavations and settling ponds:

- All operations must comply with the Mine Health and Safety Act, 1993 (Act No 85 of 1993).
- Signage warning the public of the mining area must comply with the requirements of the Mine Health and Safety Act, 1993.
- All operational minor areas must be fenced with an access control gated entrance.
- The settling ponds must be fenced with animal proof fencing to prevent the drowning of fauna that gets stuck in the settling ponds.
- Excavations must be backfilled as soon as the diamondiferous gravel was removed from the pit and the excavation is no longer needed.



Potential flooding of excavations:

- No equipment may park overnight within the excavations.
- Should the excavations be flooded by rainwater, the release of the water must be such that it does not cause erosion of the release area. The speed of water must be controlled and the damming of water within close proximity to the excavation must be avoided.

Management of access roads:

- Storm water must be diverted around the access road to prevent erosion.
- Vehicular movement must be restricted to existing access routes to prevent crisscrossing of tracks through undisturbed areas.
- Rutting and erosion of the access road caused as a result of the mining activities must be repaired by the mining right holder.

Mitigation of Overloading:

- A weighing devise must be installed at the mining area to prevent overloading;
- Proof of load weights must be filed and be available for auditing by relevant officials.

Rehabilitation of the excavations in each minor area:

- Rocks and coarse material removed during the excavation phase must be dumped into the excavation, and the excavation must be backfilled to its prior status.
- No waste may be permitted to be deposited into the excavations.
- Once overburden, rocks and coarse natural materials has been added to the excavation and it was profiled with acceptable contours and erosion control measures, the topsoil previously stored must be returned to its original depth over the area.
- The area must be fertilized if necessary to allow vegetation to establish rapidly. The site must be seeded with a local or adapted indigenous seed mix in order to propagate the locally or regionally occurring flora, should natural vegetation not re-establish within 6 months from closure of the site.
- If a reasonable assessment indicates that the re-establishment of vegetation is unacceptably slow, the Regional Manager may require that the soil be analyzed and any deleterious effects on the soil arising from the mining operation be corrected and the area be seeded with a vegetation seed mix to his or her specification.
- The mitigation measures associated with these impacts must be expanded upon as part of the closure plan and EIA process.

Rehabilitation of the mining related infrastructure in each minor area:

- Rehabilitation of the surface area shall entail landscaping, levelling, top dressing, land preparation, seeding (if required) and maintenance, and weed / alien clearing.
- All infrastructure, temporary equipment and other items used during the mining period shall be removed from the site (section 44 of the MPRDA).



- Waste material of any description, including receptacles, scrap, rubble and tyres, shall be removed entirely from the mining area and disposed of at a recognized landfill facility. It will not be permitted to be buried or burned on the site.
- Weed / Alien clearing will be done in a sporadic manner during the life of the mining activities. Species regarded as Category 1a and 1b invasive species in terms of NEM:BA (National Environmental Management: Biodiversity Act 10 of 2004 and regulations applicable thereto) must be managed and controlled on site on an ongoing basis;
- Final rehabilitation shall be completed within a period specified by the Regional Manager.
- ▶ The mitigation measures associated with these impacts must be expanded upon as part of the closure plan and EIA process.

m) The outcome of the site selection Matrix Final Site Layout Plan

(Provide a final site layout plan as informed by the process of consultation with interested and affected parties)

The most current site layout plan was compiled upon assessment of the site specific conditions and contribution of the consultation process and is attached as Appendix 4 to this document.

n) Motivation where no alternative sites were considered

Should the final Scoping Report be approved, the EIA process to follow will assess the implementation of project-, technology and/or design alternatives and in the circumstance no motivation is required in terms of this heading.

o) Statement motivating the preferred site

(Provide a statement motivation of the final site layout that is proposed)

SA1 entails the mining of an area that corresponds with the approved prospecting right area. PA1 entails the winning of alluvial diamonds and gold from minor areas (±2 ha) to be operated within the footprint of the major footprint area (20 207.3968 ha). The current project alternative proposes the simultaneous operation of six (6) minor areas through opencast and strip-mining methods, with the concentrate, recovered at the processing plant, transported to an off-site recovery plant. The operation of all minor areas will be in accordance with the conditions of the surface use agreement to be signed by the Applicant and landowner prior to the commencement of mining.

The alternatives as described above, was identified during the planning phase by the Applicant and project team, as the preferred alternatives based on the evaluation of the prospecting results. The current project proposal allows for the combined land use (agriculture and mining) of the earmarked properties as mining will take place in between the agricultural active areas (pivots, orchards etc.) even though this reduces the available mining area to ±35% of the 20 207.3968 ha application area.



As mentioned earlier, the operation of minor areas within the footprint of the major mining area will minimize the impact of mining on the receiving environment, as denuded areas will be restricted to ±12 ha at any given time. Although the exact position of the minor areas is dependent on prospecting results and the presence of diamondiferous gravel, the current proposal will entail the disturbance of only 0.06% of the mining right area at any given time, as concurrent rehabilitation (strip-mining) is proposed.

It is proposed that the layout of each minor area will in principal correspond to the site layout plan attached as Appendix 4.

As mentioned earlier, additional project alternatives can be considered during the EIA process as supplementary information is obtained, and the stakeholders and I&AP's contribute their knowledge towards the proposed project.

3. PLAN OF STUDY FOR THE ENVIRONMENTAL IMPACT ASSESSMENT PROCESS

a) Description of alternatives to be considered including the option of not going ahead with the activity

Site Alternatives

Site Alterative 1 entails the mining of an area that corresponds with the approved prospecting right (FS30/5/1/1/2/474PR), currently held by the Applicant. Although a site alternative for the major mining area (20 207.3968 ha) is not deemed viable, site alternatives are possible within the boundary of the major mining area, as the minor areas (±2 ha) will be moved in between areas of agricultural importance, buffer zones and no-go areas, and any other sensitive areas identified during the EIA process. Exclusion areas will be defined in the environmental impact assessment report.

Project Alternatives

Project Alterative 1 entails the winning of alluvial diamonds and gold from minor areas (± 2 ha) to be operated within the footprint of the major footprint area (20 207.3968 ha). The current project alternative proposes the simultaneous operation of six (6) minor areas through opencast and stripmining methods, with the concentrate, recovered at the processing plant, transported to an off-site recovery plant. The operation of all minor areas will be in accordance with the conditions of the surface use agreement to be signed by the Applicant and landowner prior to the commencement of mining. PA1 entails the disturbance of $\pm 0.06\%$ of the proposed footprint area at any given time as concurrent rehabilitation is proposed.



Additional project alternatives can be considered during the EIA process as supplementary information is obtained, and the stakeholders and I&AP's contribute their knowledge towards the proposed project.

Technology/Design Alternatives

As with the project alternatives, technology and design alternatives will be considered during the EIA process and discussed in the DEIAR. The following technology/design principles will be considered by the Applicant and project team:

- The use of permanent infrastructure as opposed to temporary infrastructure;
- The processing of the concentrate at a remote recovery plant opposed to the use of a locally established plant.

No-go Alternative

The no-go alternative entails no change to the *status quo* and is therefore a real alternative that needs to be considered. In the event that the no-go alternative is implemented the land use of the area will remain that of agriculture, crop production, and game/livestock farming with the diamond and gold resources unmined. Amongst others, the socio-economic impact of mining on current, and future land uses of the study area will be compared to the *status quo* and will be considered as part of the EIA process, and discussed in the DEIAR.

b) Description of the aspects to be assessed as part of the environmental impact assessment process

(The EAP <u>must</u> undertake to assess the aspects affected by each individual mining activity whether listed or not, including activities such as blasting, Loading, hauling and transport, and mining activities such as Excavations, stockpiles, discard dumps or dams, water supply dams and boreholes, accommodation, offices, ablution, stores, workshops, processing plant, storm water control, berms, roads, pipelines, power lines, conveyors, etc...etc.)

The aspects to be assessed as part of the environmental impact assessment process that will follow upon approval of the Scoping Report by the DMRE will include, but not be limited to, the following:

- 1. Project alternatives will be considered during the EIA process as supplementary information becomes available. Viable preferred alternatives will in turn dictate the design and layout of the proposed project as well as hone the proposed mining method.
- 2. Upon deciding on the preferred alternatives, the applicability of the listed activities identified in terms of the NEMA EIA Regulations, 2017 will be confirmed and aligned with the most recent proposal.



- 3. The need and desirability of the proposed activity will be discussed in detail and weighed against the no-go option of upholding the *status quo* at the study area.
- 4. The inputs received during the public participation process (first- and second phase) will be assessed and considered by the project team during the EIA process.
- 5. The findings, recommendations and management measure proposed in the desktop Heritage Impact Assessment (inclusive of a palaeontological opinion) will be assessed during the EIA process and incorporated into the DEIAR.
- 6. The impact of the proposed project on the physical-, biological-, and human environments will be assessed. The nature, probability and significance of the potential impacts associated with the project will be determined through the use of the above mentioned methodology.
- 7. Mitigation measures will be proposed to control, modify, remedy or stop the impacts associated with the proposed activity on the surrounding environment.
- 8. Any additional requirements submitted by the DMRE will be incorporated into the DEIAR and treated accordingly.

c) Description of aspects to be assessed by specialists

Heritage Contracts and Archaeological Consulting (HCAC) was contracted to conduct a desktop heritage impact assessment (HIA) inclusive of a palaeontological opinion of the study area. The objective of the cultural and archaeological study was:

- To obtain a good understanding of the overall archaeological and cultural heritage conditions of the area through a brief desktop study;
- To locate, identify, record, photograph and describe sites of archaeological and cultural importance through a desk-based assessment;
- Propose a study method forward;
- Ensure that all requirements of the local South African Heritage Resources Agency (SAHRA) are met; and
- Report on the results of the archaeological and cultural heritage study adhering to minimum standards as prescribed by the SAHRA and approved by the Association for Southern African Professional Archaeologist (ASAPA).

The outcome of the study was if the recommendations are adhered to, HCAC is of the opinion that the project can be approved. Once mining impact areas are fixed the impacts resulting from this can be mitigated. This will be confirmed through the field visit in the next phase of the project.



If during the any stage of the project, any archaeological finds are made (e.g. graves, stone tools, and skeletal material), the operations must be stopped, and the archaeologist must be contacted for an assessment of the finds. Due to the subsurface nature of archaeological material and graves the possibility of the occurrence of unmarked or informal graves and subsurface finds cannot be excluded.

d) Proposed method of assessing the environmental aspects including the proposed method of assessing alternatives

The impact assessment component of the EIA is subdivided into several environmental aspects to be studied as listed below (preliminary list):

- Hydrology;
- Air quality and noise ambiance;
- Fauna and flora component;
- Cultural and heritage environment;
- Socio-economic environment;
- Existing infrastructure including access roads to be affected; and
- Project alternatives including the no-go option.

Greenmined will use in-house specialists to review the environmental aspects which will be assessed as part of the environmental impact assessment process. The environmental aspects briefly described in the Scoping Report will be updated, and site and technology specific impacts and mitigation recommendations will be made and be reviewed by the project team, registered stakeholders and I&AP's, and competent authority (DMRE).

The significance of the impacts will be assessed in terms of the methodology described in Section 2 j) Methodology Used in Determining and Ranking the Significance.

e) The proposed method of assessing duration significance

The significance of the identified impacts will be determined using the approach outlined in Section 2 j) Methodology Used in Determining and Ranking the Significance. The environmental significance assessment methodology is based on the Overall Consequence x Overall Likelihood.

Consequence analysis is a mixture of quantitative and qualitative information and the outcome can be positive or negative. For the purpose of determining the environmental significance in terms of consequence, the following factors were chosen: Severity/Intensity, Duration and Extent/Spatial Scale.

The determination of likelihood is a combination of Frequency and Probability.



The multiplication of overall consequence with overall likelihood will provide the environmental significance, which is a number that will then fall into a range of LOW, LOW-MEDIUM, MEDIUM, MEDIUM-HIGH or HIGH.

Qualitative description or magnitude of Environmental Significance is qualitative and is an indication of the nature or magnitude of the Environmental Significance. It also guides the prioritizations and decision making process associated with this event, aspect or impact.

Assessing duration significance forms part of the environmental significance determination of the impacts and will be assessed accordingly.

f) The stages at which the competent authority will be consulted

The DMRE will be kept informed during the application phase. As competent authority the DMRE will were invited to comment on the Draft Scoping Report (DSR), and no comments were received to be incorporated into the FSR to be considered for approval.

Should the DMRE approve the Final Scoping Report, the draft EIA report, including all investigations, assessments and the specialist study, will be circulated for a 30-day commenting period. Any additional requirements received from the DMRE will be added to the Final EIA report to be submitted for approval.

As stipulated in the NEMA EIA Regulations, 2014 (as amended) read together with the MPRDA, 2002, the EIA process will comprise of the following:

- 1. Application for Environmental Authorization and a Mining Right uploaded with accompanying documentation to the online SAMRAD system;
- 2. The DMRE responds with reference number and accepts the application;
- 3. Draft Scoping Report circulated for perusal by I&AP's and stakeholders (including the DMRE);
- 4. Final Scoping Report (FSR) submitted to the DMRE;
- 5. The DMRE decision on FSR;
- 6. If the FSR is approved, the Draft EIA report is circulated for perusal by I&AP's and stakeholders (including the DMRE):
- 7. Final EIA report submitted to DMRE;
- 8. The DMRE decision on Final EIA report;
- 9. If the FEIAR is approved, the DMRE issues the Environmental Authorizations;
- 10. Appeal period:
- 11. Submission of the Financial Provision amount;
- 12. Approval of supporting documentation including, but not limited to, the Mine Works Programme, Social and Labour Plan, and BEE structure; and finally



13. Issuing of the Mining Right.

g) Particulars of the public participation process with regard to the Impact Assessment process that will be conducted

i) Steps to be taken to notify interested and affected parties.

(These steps must include the steps that will be taken to ensure consultation with the affected parties identified in (h) (ii) herein).

The aspects to be assessed as part of the environmental impact assessment process was added to the Draft Scoping Report that were distributed to all registered I&AP's and stakeholders for a 30-day commenting period.

I&AP's and stakeholders were notified of the availability of the Draft Scoping Report for their perusal. An electronic copy of the document were available on the Greenmined website.

All comments and recommendations received on the Draft Scoping Report were added to the Final Scoping Report to be submitted to the DMRE for approval.

ii) Details of the engagement process to be followed

(Describe the process to be undertaken to consult interested and affected parties including public meetings and one on one consultation. NB the affected parties must be specifically consulted regardless of whether or not the attended public meetings and records of such consultation will be required in the EIA at a later stage).

Public participation during the impact assessment phase of the EIA will entail a review of the findings of the EIA, presented in the Draft Scoping Report and Draft EIA and EMPr Reports. These reports will be made available for public comment as described above.

I&APs will be advised of the availability of these reports and how to obtain them. They will be encouraged to comment in writing (mail or email). Any issues, comments or suggestions raised during the comment period were added to the Comments and Response Report (CRR) that will accompanies the Final Scoping Report.

iii) Description of the information to be provided to Interested and Affected Parties.

(Information to be provided must include the initial site plan and sufficient detail of the intended operation and the typical impacts of each activity, to enable them to assess what impact the activities will have on them or on the use of their land.)

Upon approval of the Final Scoping Report, the Draft EIA report will be compiled. The Draft EIA & EMPR report will be circulated to the registered I&AP's and stakeholders for their perusal over a 30-days period.

The Environmental Impact Assessment Report and Environmental Management Programme Report templates prescribed by the DMRE in terms of the National Environmental Management



Act, 1998 in respect of listed activities that have been trigger by this application will be used to assess the information with regard to the proposed mining project.

The research and analysis with regard to the project will be processed and interpreted to compile the information required in the abovementioned template to be distributed for public comment.

h) Description of the tasks that will be undertaken during the environmental impact assessment process

The EIA process for the proposed mining project is depicted below:

- 1. Application for Environmental Authorization and Mining Right to the DMRE;
- 2. The DMRE responds with reference number and accepts the application;
- 3. Draft Scoping Report circulated for perusal by I&AP's and stakeholders;
- 4. Final Scoping Report (FSR) submitted to DMRE;
- 5. The DMRE decision on FSR;
- 6. Impact Assessment Process:
 - Project description and site environmental baseline;
 - Impact assessment;
 - Mitigation measures and recommendations;
 - EMPr compilation;
- 7. Draft EIA report circulated for perusal by registered I&AP's and stakeholders;
- 8. Final EIA report submitted to DMRE;
- 9. The DMRE decision on Final EIA report;
- 10. Announcement of Environmental Authorization and Appeal Procedure;
- 11. Opportunity to Appeal;
- 12. Submission of Financial Provision amount;
- 13. Issuing of Mining Right.

i) Measures to avoid, reverse, mitigate, or manage identified impacts and to determine the extent of the residual risks that need to be managed and monitored

Table 16: Table listing the identified impacts, residual risks to be managed and monitored.

ACTIVITY	POTENTIAL IMPACT	MITIGATION TYPE	POTENTIAL FOR
Whether listed or not listed (E.g. Excavations, blasting, stockpiles, discard dumps or dams, Loading, hauling and transport, Water supply, dams and boreholes, accommodation, offices, ablution, stores, workshops, processing plant, storm water control, berms, roads, pipelines, power lines, conveyors, etcetc.)	(e.g. dust, noise, drainage surface disturbance, fly rock, surface water contamination, groundwater contamination, air pollution etcetc)	(modify, remedy, control or stop) Through (e.g. noise control measures, storm-water control, dust control, rehabilitation, design measures, blasting controls, avoidance, relocation, alternative activity etcetc) E.g. Modify through alternative method. Control through noise control Control through management and monitoring through rehabilitation.	RESIDUAL RISK
Demarcation of site with visible beacons.	No impact could be identified.	<u>Control:</u> Implementation of proper housekeeping and site management.	LOW
Site establishment. Transport of concentrate to recovery plant.	Increased traffic on public and private access roads.	Modify: Consideration of alternatives. Control: Proper road and traffic management.	LOW
Site establishment.	Visual intrusion as a result of site establishment.	Modify: Consideration of alternatives. Control: Proper housekeeping.	LOW-MEDIUM
Site establishment.	Loss of areas of agricultural importance.	Control: Road and traffic management	LOW-MEDIUM
Site establisment.	Potential negative impact on the Vaal River and/or wetlands within the affected area.	Stop: Mining in accordance with the surface use aggreement. Control: Site management.	MEDIUM



ACTIVITY	POTENTIAL IMPACT	MITIGATION TYPE	POTENTIAL FOR
Whether listed or not listed (E.g. Excavations, blasting, stockpiles, discard dumps or dams, Loading, hauling and transport, Water supply, dams and boreholes, accommodation, offices, ablution, stores, workshops, processing plant, storm water control, berms, roads, pipelines, power lines, conveyors, etcetc.)	(e.g. dust, noise, drainage surface disturbance, fly rock, surface water contamination, groundwater contamination, air pollution etcetc)	(modify, remedy, control or stop) Through (e.g. noise control measures, storm-water control, dust control, rehabilitation, design measures, blasting controls, avoidance, relocation, alternative activity etcetc) E.g. Modify through alternative method. Control through noise control Control through management and monitoring through rehabilitation.	RESIDUAL RISK
Site establisment.	Potential impact on fauna within footprint area.	Control: Proper housekeeping.	LOW
Site establisment.	Potential impact on areas/infrastructure of heritage or cultural concern.	Stop: No-go areas excluded from the mining area. Control: Site management.	LOW-MEDIUM
Site establisment.	Potential impact on existing infrastructure within the footprint area.	Stop: No-go areas excluded from the mining area. Control: Site management.	LOW-MEDIUM
 Stripping and stockpiling of topsoil of the mining area. Excavation and loading. Processing of gravel. Backfilling of excavations. Rehabilitation of processing area. 	 Dust nuisance caused by the disturbance of soil. Dust nuisance due to the movement of earthmoving equipment. Dust nuisance generated at the processing area. Dust nuisance as a result of the rehabilitation/landscaping activities. 	Control: Dust suppression methods and proper housekeeping.	LOW
 Stripping and stockpiling of topsoil of the mining area. Excavation and loading. 	Noise nuisance caused by earthmoving machinery.	Control: Noise suppression methods and proper housekeeping.	LOW



ACTIVITY	POTENTIAL IMPACT	MITIGATION TYPE	POTENTIAL FOR
Whether listed or not listed (E.g. Excavations, blasting, stockpiles, discard dumps or dams, Loading, hauling and transport, Water supply, dams and boreholes, accommodation, offices, ablution, stores, workshops, processing plant, storm water control, berms, roads, pipelines, power lines, conveyors, etcetc.)	(e.g. dust, noise, drainage surface disturbance, fly rock, surface water contamination, groundwater contamination, air pollution etcetc)	(modify, remedy, control or stop) Through (e.g. noise control measures, storm-water control, dust control, rehabilitation, design measures, blasting controls, avoidance, relocation, alternative activity etcetc) E.g. Modify through alternative method. Control through noise control Control through management and monitoring through rehabilitation.	RESIDUAL RISK
 Processing of gravel. Backfilling of excavations. Rehabilitation of processing area. 	 Noise nuisance stemming from the processing activities. Noise nuisance caused by machinery during the decommissioning phase. 		
 Stripping and stockpiling of topsoil of the mining area. Backfilling of excavations. Rehabilitation of processing area. 	 Potential infestation of the topsoil heaps with weeds or invader plant species. Potential infestation of the reinstated areas by weeds and invader plant species. 	Control & Remedy: Implementation of an invasive plant species management plan.	LOW-MEDIUM
Stripping and stockpiling of topsoil of the mining area.	Loss/contamination of stockpiled topsoil.	Control & Remedy: Proper housekeeping and implementation of a stormwater management plan.	LOW
 Stripping and stockpiling of topsoil of the mining area. Excavation and loading. Processing of gravel. Backfilling of excavations. Rehabilitation of processing area. 	 Potential contamination of construction area and surface runoff as a result of hydrocarbon spillages. Potential contamination of surface runoff as a result of hydrocarbon spillages. Potential contamination of environment as a result of improper waste disposal. 	Control & Remedy: Proper housekeeping and implementation of an emergency response plan and waste management plan.	LOW-MEDIUM
Stripping and stockpiling of topsoil of the mining area.	Potential erosion of denuded areas.	Control & Remedy: Implementation of a stormwater management plan and closure plan.	LOW-MEDIUM



ACTIVITY	POTENTIAL IMPACT	MITIGATION TYPE	POTENTIAL FOR
Whether listed or not listed (E.g. Excavations, blasting, stockpiles, discard dumps or dams, Loading, hauling and transport, Water supply, dams and boreholes, accommodation, offices, ablution, stores, workshops, processing plant, storm water control, berms, roads, pipelines, power lines, conveyors, etcetc.)	(e.g. dust, noise, drainage surface disturbance, fly rock, surface water contamination, groundwater contamination, air pollution etcetc)	(modify, remedy, control or stop) Through (e.g. noise control measures, storm-water control, dust control, rehabilitation, design measures, blasting controls, avoidance, relocation, alternative activity etcetc) E.g. Modify through alternative method. Control through noise control Control through management and monitoring through rehabilitation.	RESIDUAL RISK
Backfilling of excavations.Rehabilitation of processing area.	Potential increase in the risk of soil erosion from reinstated but denuded area.		
Excavation and loading.Backfilling of excavations.	 Safety risk posed by open excavations. Safety risk posed by unrehabilitated excavations. 	Stop & Control: Demarcation of open excavations and proper housekeeping.	MEDIUM
Excavation and loading.	Potential flooding of excavations.	Remedy: Implementing a stormwater management plan.	LOW
Excavation and loading.	Degradation of access roads.	Modify & Control: Upgrade/repair of roads affected as a result of the mining activity.	MEDIUM-HIGH
Processing of gravel.	Increased water use within the study area.	Modify & Control: Consideration of alternatives and control of water use.	MEDIUM
Processing of gravel.	Safety risk posed by settling ponds.	Stop & Control: Demarcation of settling ponds and proper housekeeping.	LOW-MEDIUM
► Transport of concenctrate to recovery plant	Overloading of trucks impact road infrastructure.	Control: Adherence to road traffic requirements.	LOW

j) Other Information required by the competent Authority

i) Compliance with the provisions of sections 24(4)(a) and (b) read with section 24(3)(a) and (7) of the National Environmental Management Act (Act 107 of 1998) the EIA report must include the:

(1) Impact on the socio-economic conditions of any directly affected person

(Provide the results of Investigation, assessment, and evaluation of the impact of the mining, bulk sampling or alluvial diamond prospecting on any directly affected person including the landowner, lawful occupier, or, where applicable, potential beneficiaries of any land restitution claim, attach the investigation report as **Appendix 2.19.1** and confirm that the applicable mitigation is reflected in 2.5.3, 2.11.6 and 2.12 herein)

The following potential negative impacts were identified that may have an impact on the socioeconomic conditions of directly affected persons:

Visual intrusion associated with the mining:

The presence of mining related infrastructure (i.e. processing infrastructure, settling pond) as well as the excavations will impact on the visual character of the study area. The significance of this impact must be fully assessed during the EIA process taking project, design alternatives and screening methods into consideration in an attempt to reduce the impact as much as possible.

Deterioration of access roads:

Should mining related equipment park at a designated parking area within the processing area (after hours) it will reduce the number of vehicles/equipment driving on the public and private access roads. Indirectly, this will also reduce the probability of deterioration of access roads as a direct result of the mining activities. Rutting and erosion of the access road caused as a result of the mining activities will have to be repaired by the Applicant, and with the correct mitigation measures and management actions it is believed that this impact can be minimized.

Impact on the air quality and noise ambiance of the study area:

The presence of the crushing and screening infrastructure, excavations and the use of earthmoving equipment all increase the possibility of dust and noise generation as a result of the proposed mining activities. The degree of impact as well as the significance of dust and noise generation be assessed during the EIA process. By nature these impacts require constant monitoring to be implemented throughout the site establishment-, operational-, and decommissioning phases of a project.

Loss of agricultural land during the operational phase of the mine (change of land use):

The Applicant committed to enter surface use agreements with the landowners of all the properties prior to the commencement of mining. The exclusion of mining from cultivated



areas will form part of the said agreement to be signed by the landowner and Applicant. In light of this, the potential impact is deemed to be of low-medium significance as long as the commitment is honoured by the Applicant.

Safety risk posed by open excavations and settling ponds:

The operation of excavations and the use of setting ponds that are not properly fenced will pose a serious threat to both animals and humans within the study area. The potential impact can however be fully mitigated through the implementation of mitigation measures and good housekeeping practices.

The following potential positive impacts were identified that may have an impact on the socioeconomic conditions of directly affected persons:

Employment opportunities and Socio-economic impact:

The proposed labour component is expected to be 180 including management. The largest majority of this number will be employed from the immediate surrounding communities. In light of the high unemployment figures of the Tokologo municipal area, the generation of work opportunities are of high significance. As a result of the multiplier effect it is expected that the income of 180 employees will support 576 dependents, and due to the fact that most of the employees will reside within the Tokologo Municipal area, it is fair to presume that the majority of monthly earned salaries will be spent within the local area. Indirectly, through the payment for services and suppliers, the mine will also support employment of the procurement partners. The operation will contribute to the local economy in the area, both directly and through the multiplier effect that its presence will create. Equipment and supplies will be purchased locally, and wages are spent at local businesses, generating both jobs and income in the area.

Diversification of property income and joint land use:

As mentioned earlier, the Applicant committed to enter surface use agreements with the property owners, honouring the commitment to mine only in areas that does not affect the farming/business activities of the landowner. In light of this arrangement, the project proposal allows for the combined land use (agriculture and mining) of the earmarked properties as mining will take place in between the agricultural active areas (pivots, orchards etc.). Should the MR application be approved it will further allow property owners the opportunity of diversifying their property's income through the compensation paid to them by the Applicant.



(2) Impact on any national estate referred to in section 3(2) of the National Heritage Resources Act

(Provide the results of Investigation, assessment, and evaluation of the impact of the mining, bulk sampling or alluvial diamond prospecting on any national estate referred to in section 3(2) of the National Heritage Resources Act, 1999 (Act No. 25 of 1999) with the exception of the national estate contemplated in section 3(2)(i)(vi) and (vii) of that Act, attach the investigation report as **Appendix 2.19.2** and confirm that the applicable mitigation is reflected in 2.5.3, 2.11.6 and 2.12 herein)

The presence of national estate as referred to in section 3(2) of the NHRA, 1999 will be assessed by the archaeologist as part of the desktop heritage impact assessment to follow during the EIA process. The altered nature of the operational farms, being applied over, does reduce the possibility of the presence of areas/artefacts of national estate value, however this will be confirmed by an appropriately qualified specialist. The Applicant indicated that should such areas of importance be identified the recommendations of the specialist will be heeded with changes being made to the design and or layout of the proposed project.

k) Other matters required in terms of sections 24(4)(a) and (b) of the Act.

(the EAP managing the application must provide the competent authority with detailed, written proof of an investigation as required by section 24(4)(b)(i) of the Act and motivation if no reasonable or feasible alternatives as contemplated in sub-regulation 22(2)(h), exist. The EAP must attach such motivation as **Appendix 4**)

The alternatives to be considered during the impact assessment process will be done at the hand of information obtained during the site investigation, public participation process, desktop studies as well as specialist studies conducted of the study area. As discussed earlier the following alternatives will be assessed in the EIAR:

Site Alternatives

Although a site alternative for the major mining area (20 207.3968 ha) is not deemed viable, site alternatives are possible within the boundary of the major mining area, as the minor areas (±2 ha) will be moved in between areas of agricultural importance, buffer zones and no-go areas, and any other sensitive areas identified during the EIA process. Exclusion areas will be defined in the environmental impact assessment report.

Project Alternatives

Additional project alternatives can be considered during the EIA process as supplementary information is obtained, and the stakeholders and I&AP's contribute their knowledge towards the proposed project.



Technology/Design Alternatives

As with the project alternatives, technology and design alternatives will be considered during the EIA process and discussed in the DEIAR. The following technology/design principles will be considered by the Applicant and project team:

- The use of permanent infrastructure as opposed to temporary infrastructure;
- The processing of the concentrate at a remote recovery plant opposed to the use of a locally established plant.

No-go Alternative

The no-go alternative entails no change to the *status quo* and is therefore a real alternative that needs to be considered. In the event that the no-go alternative is implemented the land use of the area will remain that of agriculture, crop production, and game/livestock farming with the diamond and gold resources unmined. Amongst others, the socio-economic impact of mining on current, and future land uses of the study area will be compared to the *status quo* and will be considered as part of the EIA process, and discussed in the DEIAR.

I) UNDERTAKING REGARDING CORRECTNESS OF INFORMATION

I <u>Sonette Smit</u> herewith undertake that the information provided in the foregoing report is correct, and that the comments and inputs form stakeholders and Interested and Affected parties has been correctly recorded in the report.

Signature of the EAP DATE: 16 August 2023

m) UNDERTAKING REGARDING LEVEL OF AGREEMENT

I <u>Sonette Smit</u> herewith undertake that the information provided in the foregoing report is correct, and that the level of agreement with interested and Affected Parties and stakeholders has been correctly recorder and reported herein.

Signature of the EAP DATE: 16 August 2023